EA06 Land South of junction between Eastern Avenue and Barnwood Road

Site Historic Environment Assessments for Strategic Assessment of Land Availability (SALA)

June 2016



Contents

١.	Background	2
Ι.		.2
1.2	Site Visits	.2
1.3	Topography , Geology and Land Use	.2
1.4	Site Constraints	.2
2.	Assessment	3
2.	Archaeology, Built Heritage and Settings	.3
	2.1.1 Previous Assessments	.3
	2.1.2 Prehistoric, Roman and Saxon	.3
	2.1.3 Medieval	
	2.1.4 Post-medieval	
	2.1.5 Modern or Undated	
	2.1.6 Settings and Key Views	
2.2	, , ,	
2.3		
3.	Significance	8
3.	Intrinsic interest of the sites	8.
3.2	Relative importance of the sites	8.
3.3	B Physical extent of important elements	8.
4.	Impact of Development of Site	8
4.	Assessment Criteria	8.
4.2		
	4.2.1 Archaeology	
	4.2.2 Built Heritage	
	4.2.3 Settings	
4.3		
5.	Planning Requirements I	0
6.	Minimising HarmI	0
7.	RecommendationsI	0
8.	Conclusion	Ī
	Bibliography I	
	Appendix I: Table of designated and undesignated assets	
	Plates	
	Figures	
١ ٧.	ı ığuı => I	/

Site Historic Environment Assessment for Strategic Assessment of Land Availability (SALA)

Shona Robson-Glyde

EA06 Land South of junction between Eastern Avenue and Barnwood Road

I. Background

I.I Location

This site historic environment assessment consists of EA06 Land South of junction between Eastern Avenue and Barnwood Road located within the parish of Eastgate, in the Ward of Barnwood within the wider boundary of Gloucester City (Fig I). It consists of an area of disused land bounded by the Eastern Avenue/Barnwood Road roundabout in the north with the grounds of 92 Barnwood Road in the east and I20 and I22 Eastern Avenue in the west.

1.2 Site Visits

Site visits were undertaken in May 2016. Photographs of the site have been reproduced in this document as Plates 1-5. Archaeological information, historic maps and plans have also been reproduced as Figs 2-4.

1.3 Topography, Geology and Land Use

The site encompasses an area of 0.275 hectares (Fig I), is centred on NGR SO 8544 1452 and is located on fairly level ground. It lies at a height of between 24.55m and 24.0m AOD.

The underlying bedrock is 'Blue Lias Formation And Charmouth Mudstone Formation (Undifferentiated)' (BGS 2015). This is a sedimentary bedrock formed approximately 183 to 204 million years ago in the Jurassic and Triassic Periods. These rocks were formed in warm shallow seas with carbonate deposited on platform, shelf and slope areas. The bedrock is overlain by superficial deposits of 'Cheltenham Sand And Gravel' formed up to 3 million years ago from material accumulated by downslope movement (ibid). The soils overlying the area are a sandy to sandy loam type (UKSO 2015).

The last use of the site was as an area of open grassland which is shown in aerial photographs taken in 1999 with greenhouses covering much of the area.

1.4 Site Constraints

A table detailing all the designated and undesignated assets within and in the area of the site is included in Appendix 1.

There are no scheduled monuments or listed buildings contained within the EA06 site. The closest scheduled monument is about 1.5 km to the west and the closest listed building is around 500m to the west. The EA06 site is not part of a registered park or garden or a battlefield and is not within a conservation area.

There are no open planning applications for the site and it appears not to have a planning history.

2. Assessment

2.1 Archaeology, Built Heritage and Settings

A search of the Gloucester City Council Historic Environment Record (HER; GUAD numbers) for the site and its surrounding area revealed a number of records relating to the buried archaeology of the EA06 site area. This was enhanced by a search of records included in the National Heritage List for England (NHLE) and the National Monuments Record (NMR). The relevant records are shown on Figure 2 and discussed below.

2.1.1 Previous Assessments

There has only been one previous assessment within the area around the EA06 site. This geophysical survey (GUAD1960) revealed possible archaeological features.

2.1.2 Prehistoric, Roman and Saxon

Whilst no prehistoric activity was recorded within the vicinity of the EA06 site, areas of activity have been recorded to the east along Barnwood Road. There is also a large area of Romano-British activity to the east including a cemetery.

Unlike prehistoric evidence, in the area of the EA06 site Roman activity has been recorded. Within the site itself a number of Roman coins have been found. An As of Domitian (GUAD5) dated to 87AD was found in the north of the site with two other coins found close by (GUAD6). These coins were Antoninianus' of Tetricus I and Tetricus II dated between 2701 and 274AD. To the west along Barnwood Road, a Roman inhumation (GUAD18) was uncovered along with a lamp containing a Dupondius of Antonia dating to between 41 and 54AD. Three other coins were also recovered here; an As of Nero (54-69AD)' an Ae3 of Crispus (317-326AD) and an Ae3 of Constantius I (323-361AD).

2.1.3 Medieval

Archaeology

Medieval evidence within the vicinity of the EA06 site consists mainly of stray finds. At 38 Barnwood Road (GUAD4) a medieval socketed and barbed iron arrowhead was found with other medieval material. Close to this a bronze harness mount (GUAD17) was recovered and not far away a 13th century pendant (GUAD16) was found, possibly a horse pendant. This rectangular pendant had a heraldic design with a central bird and trefoils in the corners. Where the railway line crosses the Barnwood Road, a watching brief (GUAD1824) recorded a number of sunken medieval street surfaces. To the north of the EA06 site a watching brief on Windfall Way (GUAD1696) recorded the remains of medieval field systems.

Built Heritage

To the north west of the EA06 site the grade II listed Old House (NHLE1271566) has been subject to a building assessment (GUAD2194). This revealed that the house was first constructed in the early 15th century as a cruck framed building. The listing description describes the house as late 16th century but does detail that the house was formerly a farmhouse. Another grade II listed building, Old Rectory (NHLE1271565) is also located north west of the FS05 site. The Old Rectory is described in the listing information as 16th century or earlier. It was formerly a farmhouse before it became a rectory and is now a house.

2.1.4 Post-medieval

Archaeology

There has been little post-medieval archaeology recorded within the area of the EA06 site. This may be partly because of the large amount of more modern development within the area. To the west of the EA06 site, at 72 Barnwood Road, a watching brief (GUAD1430) revealed evidence of a post-medieval field boundary ditch in its southern trench. To the north, an evaluation at 101 and 103 Barnwood Road (GUAD2237) also revealed a post-medieval boundary ditch but this was truncated by modern activity.

Built Heritage

The area around the EA06 site became more built-up during the 19th century. The area was fairly rural, located on the western edge of Barnwood, but the construction of areas of housing in the 19th century caused expansion of the village towards Wotton in the west. Portions of this housing have survived including the row of houses of 50 to 70 (even) Barnwood Road, labelled Chedworth Villas on the 1880s Ordnance Survey, and the adjoining 76 Barnwood Road, called Laurel Lawn in the 1880s. The houses of Ebor Road, originally Ebor Terrace, were built at the end of the 19th century. To the south east of the FS05 site a large house called The Limes was built in the early to mid 19th century.

Surviving medieval buildings were also altered in this period. The listed Old Rectory (NHLE1271565) was altered in the 17th century and again in the early to mid 19th century in a Tudor style. Pevsner describes this phase of the structure as 'patterned tiled roof, gables with pierced bargeboards, Tudor Gothic windows under hoodmoulds, and a square bay with balustrade and pinnacles' (Verey and Brooks 2002, p503). The grade II listed The Old House (NHLE1271566) was partly remodelled in the 17th century and extended in the 18th century and then altered in the 19th and 20th century.

2.1.5 Modern or Undated

Archaeology

Only two records of modern archaeological deposits in the area of the EA06 site are known. A watching brief (GUAD1364) at Northbrook Road revealed a spread of demolition rubble from a modern structure. At 101 and 103 Barnwood Road, an evaluation (GUAD2237) revealed a large amount of modern truncation of post-medieval deposits including modern building foundations.

A number of archaeological investigations revealed only garden or plough soils and natural geology. These were watching briefs at 106 Barnwood Road (GUAD1773) and at109 Barnwood Road (GUAD1293 and GUAD2239). Other investigations are recorded as revealing no archaeological features at Luther Challis Business Park (GUAD1527), Elmbridge Infants School (GUAD1638) and 17 Ebor Road (GUAD 1610).

Built Heritage

Given the expansion of housing in the suburbs of Gloucester in the early to mid 20th century, it is not surprising that many buildings of this age survive in the area around the FS05 site. The only structure worthy of note here is Royal Mail House on the corner of Eastern Avenue and Barnwood Road to the west of the EA05 site. This structure was built in the late 1950s to early 1960s and first appears on an Ordnance Survey map of 1962.

2.1.6 Settings and Key Views

'The NPPF makes it clear that the setting of a heritage asset is the surroundings in which a heritage asset is experienced. Its extent is not fixed and may change as the asset and its surroundings evolve' (HE 2015d,

p2). Whilst setting is itself not a heritage asset, its importance lies in what it contributes to the significance of the heritage asset.

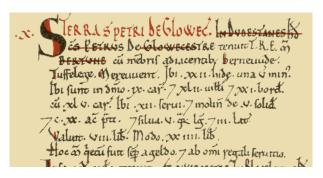
Views into the EA06 site are completely screened in the north along the Barnwood Road and Eastern Avenue roundabout although there is a break in the screening in the north west corner for a gate to access the site. Views into the site from the footpath along the southern boundary are also completely screened.

There are no listed buildings or conservation areas within the vicinity of the EA06 site that would be affected by development within the site.

2.2 History and Map Regression Analysis

The EA06 site sits between the two historic areas of Barnwood and Wotton. The earliest evidence for people within the area of Barnwood can be dated back well into the prehistoric period. Darvill describes Barnwood as 'the most prolific site yielding Acheulian implements' (Darvill 1987, p20) in the Severn Valley. This Lower Palaeolithic use of the area continued into the Upper Palaeolithic of around 40,000 years ago with further objects being found in the gravels at Barnwood (ibid, p23). Late Neolithic flint tools and Mortlake ware pottery have also been found at Barnwood (ibid, p69), thereby continuing the use of the area to 2500-2000 BC. From the same period, a Beaker settlement, including pottery, flint scrapers and a knife, was found in the Barnwood area (ibid, p82) showing that the late Neolithic peoples were not only passing through the area. Close to the settlement was also a Beaker burial (ibid, p86). An early Iron Age burial of a young woman (GUAD50) was also found (ibid, p151). Along with ephemeral traces of late Iron Age occupation (ibid, p162), two distinct clusters of late Iron Age cremations have been found at Barnwood (ibid, p170).

Following the prehistoric usage and occupation of the area, the area was heavily used by the Romans as shown by the large number of sites to the east of the EA06 site (Fig 3). The most significant of these sites is a large cemetery (GUAD52) close to the Barnwood Road that contained 100 inhumations and 50 cremations. It is even marked on the 1924 Ordnance Survey. With further inhumations and cremations (GUAD48, GUAD1120 and GUAD1248) found to the west and east of the initial excavation it is likely that the cemetery extended much further than originally thought. The burials all date to the 1st to 2nd centuries. McWhirr notes that 'this cemetery must have served a settlement close by and is unlikely to be associated with Gloucester 2.5km away' (McWhirr 1986, p165). Evidence of this settlement was found with a building of 1st century date (GUAD1243) along with a large pit and a 2nd century ditch(GUAD1219) being uncovered close to the cemetery. Further settlement remains are likely to exist close to this area.



The settlement of Barnwood was included as part of the Abbots Barton in the Domesday survey (Moore 1982, 10,1). The entry states that 'St Peter's of Gloucester held the manor of (Abbots) Barton with the attached members, Barnwood, Tuffley and Morwents (End) before 1066' (ibid). Inclusion within the Domesday survey shows that there was a settlement at Barnwood in Saxon times. No evidence of this

has been found however. It is likely that, because Barnwood was included as part of the farming manor of Abbots Barton, the settlement consisted mainly of scattered farm tenants.

Barnwood was called *Berneuude* in the Domesday survey in 1086 and in 1235 it was known as *Bernwude* (Baddeley 1913, p15). The 'Nominum Villarum' of the early 14th century records it as *Berenwode* (ibid). There is some uncertainty as to the meaning of the name with two possible interpretations existing. The second part of the name *wudu* means 'a wood' in Old English. The first part of the name, also Old English, may have derived from *Beorna*, a personal name, or *beorn* meaning warrior. Thus Barnwood means either 'Beorna's wood' or 'warriors wood' (Ekwall 1960, p43). The land of Barnwood was apparently given to St Peter's Abbey by William the Conqueror (Rudder 1779, p261) and was owned by St Peter's until the dissolution when it was given by Henry VIII to the Dean and Chapter of Gloucester Cathedral. Barnwood church was constructed by the 12th century, with a manor close by it, to the south of Barnwood Road, the Roman Ermin Street. Barnwood developed as a roadside settlement strung out along Ermin Street until by the late 18th century it had around 35 houses on the road, many set in small orchards and several with farm buildings (Herbert 1988, p411). Many of these buildings were replaced by the later development of the village. By the later 19th century, the settlement was dominated by the Barnwood House Mental Hospital which lay between the Manor House and Church Lane.



Wotton was an early settlement on Ermin Street (Barnwood Road), to the north east of Gloucester Cross. The settlement was certainly in existence in Anglo-Saxon times as it is

recorded in a charter of around 848 AD (Birch 1887, p35). At this time it is known as 'Wudotune'. The name Wotton means 'farm-enclosure by, or in, the wood' (Baddeley 1913, p167). By the time of the Domesday survey of 1086, the name of the settlement is recorded as 'Utone' (Moore 1982, 36,1). It was a small settlement of only two hides, eight households with a taxable value of only two geld units. Prior to the conquest, it was held by Godric, who held a large amount of land within Gloucestershire, and it was worth 30s. After the conquest, William Breakwolf held the settlement for the King and it was worth 60s. There were only four smallholders and four slaves and they could field two lord's plough teams.

By 1327, fourteen people were deemed affluent enough to be assessed for the lay subsidy roll (Herbert 1988, 388). The existence of late medieval buildings along Barnwood Road shows that it was still a successful settlement at this time, although it was predominantly a farming area that was not densely populated. The area of Wotton was one of the outlying hamlets of Gloucester forming part of the 'inshire' of Gloucester and Dudstone Hundred. The inshire was an area within the County of Gloucester but with separate County status that was administrated by Gloucester. After the Restoration, as a punishment for siding with the Parliamentarians, the inshire outside the Gloucester City boundary was returned to the County. Wotton had, essentially, been divided and it became two parishes, Wotton St Mary (Within) inside the City boundary and Wotton St Mary (Without) outside the City boundary.

The earliest historic maps of the area of the EA06 site are not very detailed. The Saxton map (Fig 3) of the later 16th century shows only settlements with churches and the River Severn with Gloucester very prominent. Barnwood can be seen on this map and it is also shown on the 1646 Blaeu map which is very similar. Wooton however does not appear on either map. The 1794 Cary map (Fig 3) includes roads and shows Gloucester prominently but does not have any other detail of the city. The two settlements of Barnwood and Wooton can be seen very close to each other. The 1811 Dawson map (Fig 3) includes more detail but the area of the EA06 site can be seen as open land not even containing trees. The 1828-31 Ordnance Survey (Fig 3) shows how settlement has take place in a

linear fashion along the Barnwood Road between Wotton and Hucclecote with very little encroachment into the rural areas to the north and south of the road. This map appears to show a single building within the EA06 site close to the Barnwood Road and the railway line is marked upon this map to the west of the site.

The first of the detailed maps of the area is the 1883 Ordnance Survey (Fig 3). The EA06 site is very visible on this map containing a row of houses against the Barnwood Road with narrow back plots for gardens. The area around the site, to the east of the railway lane, is predominantly rural with Bridge Farm and its fields to the north and north west. To the west of the railway is the edge of Wotton and the beginnings of the Victorian suburban expansion of housing. The row of houses within the EA06 site is still shown on the 1902 Ordnance Survey (Fig 4) along with a number of outbuildings now in the gardens. Bridge Farm to the west has expanded slightly north of the Barnwood Road and to the west of the railway line, the expansion of housing can be seen to have continued since the 1880s map. This continued expansion can also be seen on the 1923 Ordnance Survey (Fig 4) although it is restricted by the railway line and does not continue beyond this. The buildings of the EA06 site have not changed by the time of this 1923 map but to the south east can be seen the beginnings of a new housing estate being constructed. By the 1938 map (Fig 4), this new estate has been completed, Grove Crescent, along with new houses along the Barnwood Road to the north and east of the EA06 site. Within the site there is still no change of the buildings or the gardens.

The Land Utilisation Survey of 1942 (Fig 4) shows the EA06 site shaded purple meaning 'houses with gardens sufficiently large to be productive of fruit, vegetable, flowers, etc'. The site has 'meadowland and permanent grass', coloured with green stripes, to the south and west on this map. The largest change visible on the Ordnance Survey of 1955-6 (Fig 4) is the wide new road, Eastern Avenue, and roundabout that have been built to the immediate west of the EA06 site and has removed a large section of the farmland of Bridge Farm. To the south west of the site, more houses have been constructed along the new Colin Road but the EA06 site is unchanged. The 1971 Ordnance Survey (Fig 4) shows that Bridge Farm to the west of the EA06 site has been demolished and a depot has been erected in its place. The buildings to the north of the Barnwood Road belonging to the farm have also been demolished with a factory being constructed to the north alongside the railway. The EA06 site is unchanged but to the south of it a number of buildings have been constructed along Eastern Avenue. Modern maps (Fig I) show that when the Barnwood Road and Eastern Avenue roundabout was expanded, the buildings within the EA06 site were completely demolished leaving an area of what is now scrubland. An aerial photograph taken in 1999 shows that the area of the site was used as a plant nursery and contained a number of temporary buildings. A photograph of 2009 shows that these structures have been demolished but the footprint of them can be seen on a photograph of 2012.

2.3 Potential for Further Assets

Despite the location of the EA06 site between two areas of high archaeological use and between the two settlement areas of Wotton and Barnwood, archaeological evidence recovered close to the site has been very limited. The area around the site has been subject to high levels of development with the construction of Eastern Avenue and the large roundabout immediately adjacent to the site which is likely to have removed a large amount of archaeological evidence. The EA06 site itself has also been developed in the past, with a row of houses existing on the site followed by the temporary buildings of a plant nursery. However, it is still possible for archaeological remains to exist within the site especially given its location along the edge of the Ermin Street Roman road. Roman settlements

were located alongside roadways such as Ermin Street. Whilst it is unlikely for a large settlement to exist this close to the major town of Glevum (Gloucester), it is possible that a small outlying farming settlement could exist in the area.

3. Significance

3.1 Intrinsic interest of the site

The area of the EA06 site holds interest for the potential archaeological features that may exist upon the site.

3.2 Relative importance of the site

There are no designated heritage assets within the EA06 site and it therefore holds little national importance. Although there are a small number of designated assets within the vicinity of the site, none of them are associated with the site itself.

3.3 Physical extent of important elements

The physical extent of important features on the site cannot be identified because any archaeological features that could exist on the site have yet to be investigated.

4. Impact of Development of Site

4.1 Assessment Criteria

The NPPF (DCLG 2012) policy on harm to heritage assets is set out in paragraphs 132 to 134. This is further discussed in the NPPG (NPPG 2014) in paragraph: 017 (Reference ID: 18a-017-20140306) and paragraph: 018 (Reference ID: 18a-018-20140306) of the section on 'Conserving and Enhancing the Historic Environment'. The impact assessment table below has been produced with reference to these policies and guidance.

The site historic environment assessments will consider the impact of development for the allocation sites and will use the criteria cited in the following table.

Major	Demonstrable improvement to a designated heritage asset of the highest order (or its			
Enhancement	setting), or non-designated asset (or its setting) of interest of demonstrable significance			
	equal to that of a scheduled monument. Designated assets will include scheduled			
	monuments, grade I/II* listed buildings, grade I/II* registered parks and gardens, registered			
	battlefields, protected wrecks or World Heritage Sites.			
	Improvement may be in the asset's management, its amenity value, setting, or			
	documentation (for instance enhancing its research value). It may also be in better revealing			
	a World Heritage Site or Conservation Area			
Enhancement Demonstrable improvement to a designated heritage asset (or its setting), or r				
	designated asset (or its setting) of interest such that the level of improvement will			
	demonstrably have a minor affect on the area and its heritage resource, either at a local or			
regional level. For instance grade II listed buildings, Conservation Areas and u				
	heritage assets important at a sub-national level.			
	Improvement may be in the asset's management, its amenity value, setting, or			
documentation (for instance enhancing its research value).				
Neutral Impacts that have no long-term effect on any heritage asset.				
Minor Harm	Minor harm to a designated heritage asset (or its setting), or non-designated asset (or its			
	setting) of interest such that the level of harm will demonstrably have a minor affect on the			
	area and its heritage resource, either at a local or regional level. For instance grade II listed			
buildings, Conservation Areas and undesignated heritage assets important at				
	level.			

Moderate	Minor harm to a designated heritage asset (or its setting) of the highest significance or non
Harm	Minor harm to a designated heritage asset (or its setting) of the highest significance or non-designated asset (or its setting) of interest of demonstrable significance equal to that of a scheduled monument. For instance scheduled monuments, grade I/II* listed buildings, grade I/II* registered parks and gardens, registered battlefields, protected wrecks or World Heritage Sites.
	Harm to a designated heritage asset (or its setting), or non-designated asset (or its setting) of interest such that the level of harm will demonstrably affect the area and its heritage resource, either at a local or regional level. For instance grade II listed buildings, Conservation Areas and undesignated heritage assets important at a sub-national level.
Major Harm	Harm to a designated heritage asset (or its setting) of the highest significance, or non-designated asset (or its setting) of interest of demonstrable significance equal to that of a scheduled monument. For instance scheduled monuments, grade I/II* listed buildings, grade I/II* registered parks and gardens, registered battlefields, protected wrecks, World Heritage Sites or harm to a building or other element that makes a positive contribution to the significance of a Conservation Area as a whole. Substantial harm to, or loss of, a designated heritage asset (or its setting), or non-designated asset (or its setting) of interest such that the level of harm or loss will demonstrably affect the area and its heritage resource, either at a local or regional level. For instance grade II listed buildings, Conservation Areas and undesignated heritage assets important at a sub-national level.
Substantial	Substantial harm to, or loss of, a designated heritage asset (or its setting) of the highest
Harm	significance, or non-designated asset (or its setting) of interest of demonstrable significance equal to that of a scheduled monument. For instance scheduled monuments, grade I/II* listed buildings, grade I/II* registered parks and gardens, registered battlefields, protected wrecks, World Heritage Sites or the loss of a building or other element that makes a positive contribution to the significance of a Conservation Area as a whole
Unknown	Where there is insufficient information to determine either significance or impact for any heritage asset, or where a heritage asset is likely to exist but this has not been established, or where there is insufficient evidence for the absence of a heritage asset. For instance where further information will enable the planning authority to make an informed decision.

4.2 Assessment of Harm

4.2.1 Archaeology

The impact upon the unknown archaeological remains suspected to survive within the site cannot be quantified in detail as there are no proposals for comparison. However, given the nature of modern development, the depth of foundations and drainage, it is likely that any archaeology would be removed as a result of the development. This would cause **Major Harm** to the heritage assets.

4.2.2 Built Heritage

Development within the EA06 site would not have an impact upon any historic buildings.

4.2.3 Settings

Development within the EA06 site would not have an impact upon the setting of any Conservation Areas or designated assets.

4.3 Improvements and Enhancements

Retention of the planting along the boundaries of the EA06 site would screen any structures within the site from the Eastern Avenue and Barnwood Road roundabout and would be an **enhancement** to any development and the site.

5. Planning Requirements

Any application for this site should be supported by a description of the significance of heritage assets likely to be affected by the proposed development. In the first instance applicants should provide a desk-based assessment describing the archaeological potential of the site.

Should the assessment indicate that the proposed development has the potential to conflict with buried archaeological remains, then there will be a need to undertake an archaeological evaluation (trial trenching supported by geophysical survey) to investigate in detail the presence/absence, character, significance and depth of archaeological remains within the site.

Should the assessment indicate that the proposed development has the potential to conflict with built heritage elements, then there will be a need to undertake built heritage assessment (proportionate to the significance of the heritage asset) to investigate in detail the character, history, dating, form and archaeological development of the specified structure on the site.

Reports outlining the results of each stage of work will need to be submitted in support of the application. This is in accordance with paragraph 128 of the NPPF (DCLG 2012) and policies BE.32 and BE.33 of the Second Stage Deposit Draft of the Gloucester Local Plan 2002 (GCC 2002).

A design and character assessment would need to be produced in order to provide information on heights, massing and scale of the proposed development. This is in accordance with paragraphs 61, 64 and 131 of the NPPF (DCLG 2012) and policies BE.7 and BE.22 of the Second Stage Deposit Draft of the Gloucester Local Plan 2002 (GCC 2002).

6. Minimising Harm

Should any development be proposed, then a number of actions are recommended to mitigate the impacts identified above.

- Desk-based assessment of the site, in line with relevant guidance produced by the ClfA (ClfA 2014f) and Historic England (EH 2010).
- Geophysical survey of the site, in line with relevant guidance produced by the ClfA (ClfA 2014d).
- Key views should be retained within any development.
- Evaluation trenches to identify any possible buried archaeological remains followed by, if necessary, excavation in advance of development or watching brief during construction, in line with relevant guidance produced by the CIfA (CIfA 2014a; CIfA 2014b; CIfA 2014c).
- Retention of the existing planting around the boundary of the site. Additional screening to be added where needed to reduce the visual impact of development.
- Full reporting, publication and dissemination of all results.

The scope and specification of any works would be agreed with the Gloucester City Archaeologist and the Principal Conservation and Design Officer.

7. Recommendations

The criteria used for the recommendations are detailed in the table below.

Development allowed	Development can go ahead with no mitigation subject to planning approval of
	proposals and designs.

Development	Development can go ahead but following a stage or number of stages of		
Allowed -mitigation	mitigation designed to alleviate the impacts of any proposal. Also subject to		
programme	planning approval of proposals and designs.		
No development	No development within this area.		

The recommendations are mapped on Figure 5.

The January 2015 SALA report (GCC 2015a) includes the EA06 site and describes it as 'Employment allocation' and 'Currently constrained by access but could deliver offices' (ibid, Appendix 2). Should the site be approved for development for residential, business or industrial use then certain areas of the site would need to be left free of development and some would involve mitigation from the impacts identified above.

8. Conclusion

This assessment has looked at the heritage assets within and in the area of the EA06 site and discussed the past and present uses of the site. It has looked at the potential for unknown heritage assets to exist with the site and whether they would be at risk of harm from a development. It is considered that development on the EA06 site could be delivered without significant impact on the heritage assets of the site provided that the actions proposed to minimise the impacts of development, as detailed above, are followed.

Taking into account the impacts discussed and the recommendations to avoid harm to the heritage assets, of the 0.275 hectares of the site, a total area of 0 hectares would be unavailable leaving an area of **0.275 hectares available for development**. This figure is indicative only – the final extent of mitigation will need to be agreed in consultation with the City Archaeologist and Principal Conservation and Design Officer.

9. Bibliography

Baddeley, W, St Clair, 1913 Place-names of Gloucestershire: a Handbook, Gloucester

BGS 2015 *Geology of Britain*, British Geological Survey (http://mapapps.bgs.ac.uk/geologyofbritain/home.html?) accessed 29th September 2015

Birch, W de G (ed), 1887 Cartluarium Saxonicum, Volume II, Part I, London

ClfA 2014a Standard and Guidance for an Archaeological Watching Brief, Chartered Institute for Archaeologists

ClfA 2014b Standard and Guidance for Archaeological Excavation, Chartered Institute for Archaeologists

ClfA 2014c Standard and Guidance for Archaeological Field Evaluation, Chartered Institute for Archaeologists

ClfA 2014d Standard and Guidance for Archaeological Geophysical Survey, Chartered Institute for Archaeologists

ClfA 2014e Standard and Guidance for the Archaeological Investigation and Recording of Standing Buildings and Structures, Chartered Institute for Archaeologists

ClfA 2014f Standard and Guidance for Historic Environment Desk-based Assessment, Chartered Institute for Archaeologists

Darvill, T, 1987 Prehistoric Gloucestershire, County Library Series, Gloucestershire County Library

DCLG 2012 National Planning Policy Framework, Department for Communities and Local Government

EH 2010 Understanding Place, Historic Area Assessments: Principles and Practice, English Heritage (now Historic England)

Ekwall, E, 1960 The Concise Oxford Dictionary of English Placenames, Oxford

GCC 2002 City of Gloucester Local Plan: Second Stage Deposit, Gloucester City Council, draft document dated August 2002

GCC 2015a Strategic Assessment of Land Availability, Gloucester City Council, document dated January 2015

HE 2015d The Setting of Heritage Assets, Historic England

Herbert, N M (ed), 1988 A History of the County of Gloucester: Volume 4, the City of Gloucester, Victoria County Histories

McWhirr, A, 1986 Roman Gloucestershire, County Library Series, Gloucestershire County Library

Moore, J S, 1982 Domesday Book, 15 Gloucestershire, Phillimore, Chichester

NPPG 2014 http://planningguidance.planningportal.gov.uk/, accessed 1st Sept 2015

Rudder, S, 1779 A New History of Gloucestershire, Cirencester

UKSO 2015 Soils Map Viewer, UK Soil Observatory, (http://mapapps2.bgs.ac.uk/ukso/home.html?) accessed 29th September 2015

10. Appendix 1: Table of designated and undesignated assets

Those marked in **bold** are within the site.

HER	Name	Period	Туре	Details
GUAD4	38 Barnwood Road	Medieval	Arrowhead	Stray find. Medieval socketed and
				barbed iron arrowhead found in
				association with other medieval
				material.
GUAD5	74 Barnwood	Roman	Coin	Stray find. As of Domitian
	Road			COSXIII dated 87 AD
GUAD6	74 Barnwood	Roman	Coins	Stray find. Antoninianus' of
	Road			Tetricus I (271-274 AD) and
				Tetricus II (273-274AD)
GUAD16	Barnwood	Medieval	Pendant	Stray find. 13 th century heraldic
				pendant. Rectangular with 'bird' in
				centre and trefoils in corners.
				Possibly a horse pendant
GUAD17	Barnwood	Medieval	Harness Mount	Stray find. Medieval bronze harness
		1		mount.
GUAD18	Barnwood	Roman	Excavation	Inhumation with a lamp containing a
				Dupondius of Antonia (41-54AD).
				Other coins also recovered
				including an As of Nero (54-69AD),
				Ae3 of Crispus (317-326AD) and an
CLIA D 1202	100 D)A/ . I	Ae3 of Constantius I (323-361AD)
GUAD 1293	109 Barnwood Road	- Marilana	Watching Brief	Natural soils and geology recorded.
GUAD1364	Northbrook Road	Modern	Watching Brief	Demolition rubble from a modern
CLIA DI 430	72.0	.	\\\\ \ \ \ \ \ \ \ \ \ \ \ \ \ \ \ \ \	structure revealed.
GUAD1430	72 Barnwood Road	Post-	Watching Brief	Post-medieval field boundary ditch
GUAD 1527	Luther Challis	medieval	Evaluation	uncovered in southern trench
GUAD1327	Business Park	-	Evaluation	No archaeological features recorded.
GUAD1610	17 Ebor Road	-	Watching Brief	No archaeological features
GOADIOIO	17 EDOI ROAG	1	Watering Brief	recorded.
GUAD1638	Elmbridge Infants	-	Watching Brief	No archaeological features
00/10/0	School		Tracelling Brief	recorded.
GUAD1696	Windfall Way	Medieval	Watching Brief	Medieval field systems recorded.
GUAD1773	106 Barnwood Road	-	Watching Brief	Only garden soils recorded
GUAD1824	Barnwood Road/	Medieval	Watching Brief	Sunken medieval street surfaces
	Railway bridge			
GUAD1960	Elmbridge Road	-	Geophysical	Assessment of large area.
			Survey	
GUAD2239	109 Barnwood Road	-	Watching Brief	Only natural geology recorded
GUAD2237	101 and 103	Post-	Evaluation	Post-medieval boundary ditch
	Barnwood Road	medieval		truncated by modern building
		Modern		foundations
NHLE1271565	Old Rectory,	Medieval	House	Grade II listed house, formerly
	16 Barnwood Road	Post-		rectory, originally farmhouse. 16 th C
		medieval		or earlier, altered in 17 th C with
				early to mid 19 th C alterations in
				Tudor style.
NHLE1271566	The Old House,	Medieval	House	Grade II listed former farmhouse of
	30 Barnwood Road	Post		Wotton Farm. Timber-frame with
		medieval		stuccoed brick. 16 th C remodelled
				in 17 th C and extended in 18 th C
		1		with alterations of 19 th and 20 th C.

II. Plates



Plate I View from the north showing screening along north boundary



Plate 2 View looking west along north boundary



Plate 3 View into site from the north

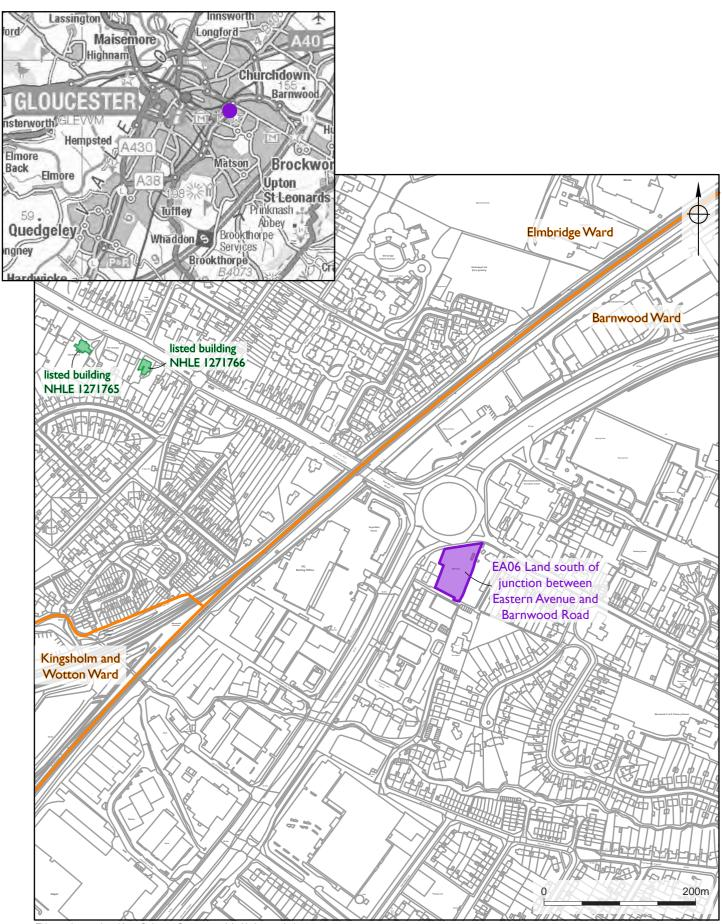


Plate 4 1999 aerial view of site, showing nursery buildings

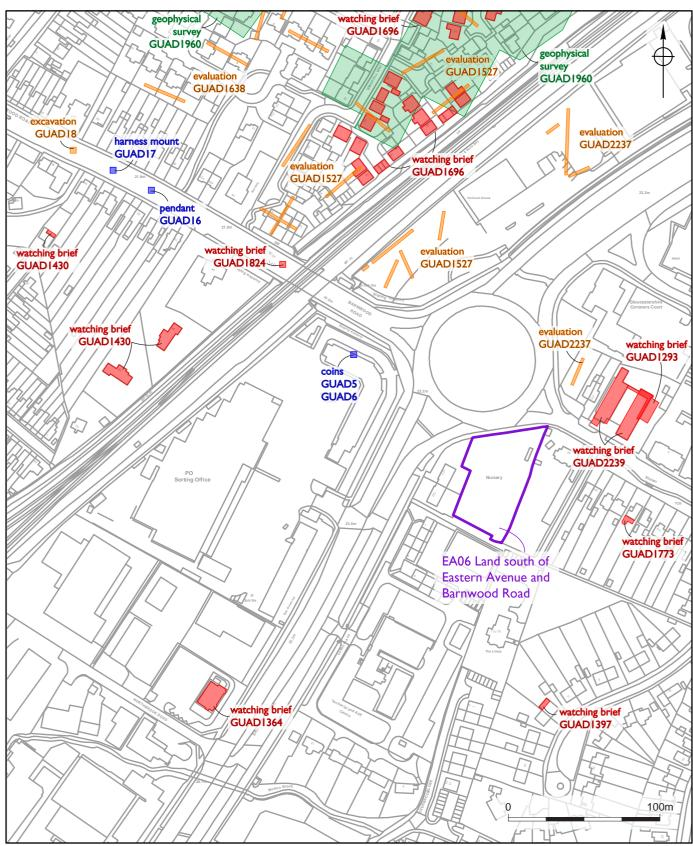


Plate 5 2012 aerial photograph of the site showing footprint of earlier buildings

12. Figures



This map is reproduced from Ordnance Survey material with the permission of Ordnance Survey on behalf of the Controller of Her Majasty's Stationary Office © Crown Copyright. Unauthorized reproduction infringes Crown Copyright and may lead to prosecution or civil proceedings. Licence 100019169. 2015



This map is reproduced from Ordnance Survey material with the permission of Ordnance Survey on behalf of the Controller of Her Majasty's Stationary Office © Crown Copyright. Unauthorized reproduction infringes Crown Copyright and may lead to prosecution or civil proceedings. Licence 100019169. 2015

Figure 2 - Archaeological Information

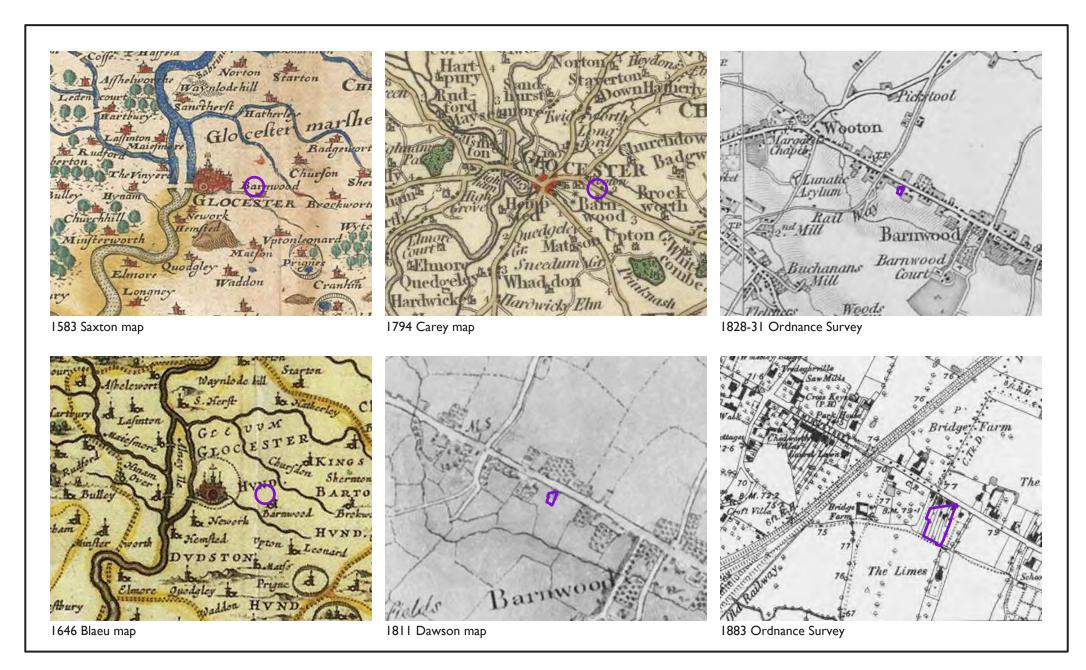


Figure 3 - Historical mapping

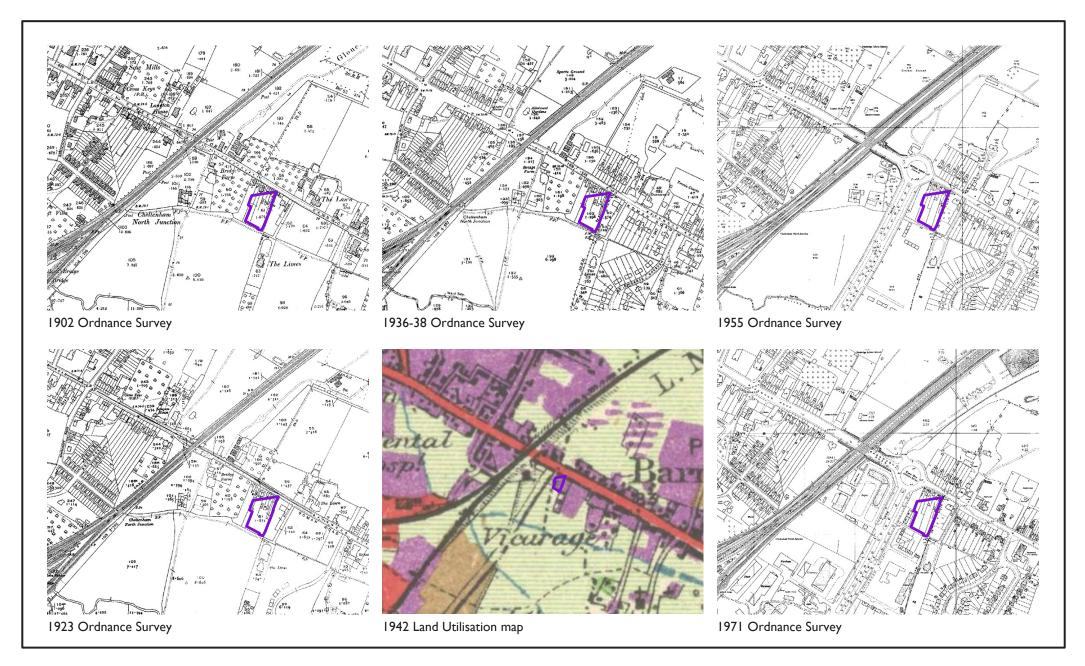
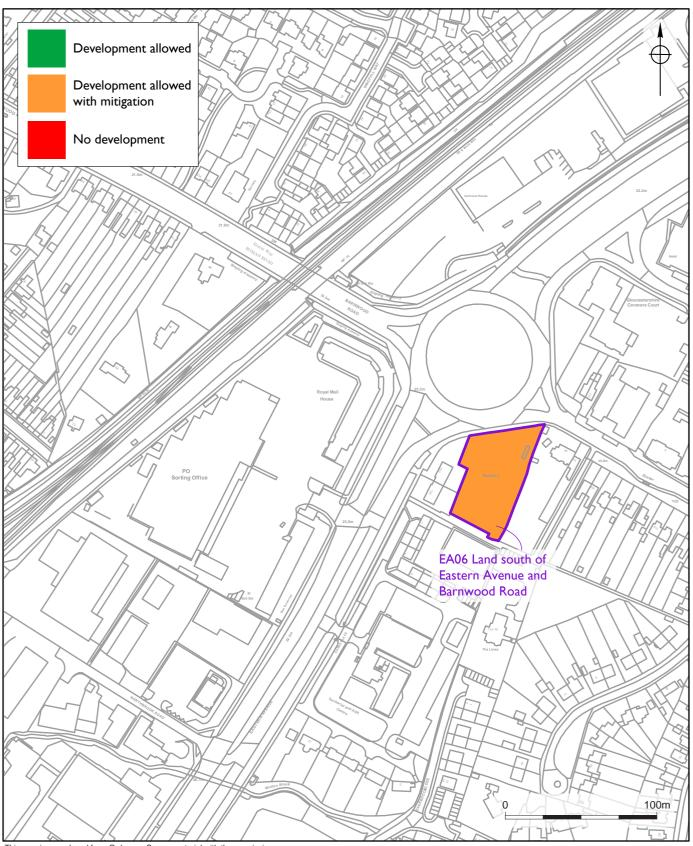


Figure 4 - Historical mapping



This map is reproduced from Ordnance Survey material with the permission of Ordnance Survey on behalf of the Controller of Her Majasty's Stationary Office © Crown Copyright. Unauthorized reproduction infringes Crown Copyright and may lead to prosecution or civil proceedings. Licence 100019169. 2015

Figure 5 - Recommendations