Gloucester City Council

DESIGNING SAFER PLA Designing Safer Places

Interim Adoption Supplementary Planning Document
August 2008







In positively shaping the built environment those involved in the process have a social obligation and a crucial role to play in improving not only the safety of places, but also the perception of safety experienced by the people using those places.

Gloucester City Council is increasingly aware of the impact that the fear of crime has on the opportunities people feel are available to them, and how this influences the way they are able to enjoy their environment. Under the City Council's Regeneration Priorities for investment and improvement, the City Council is committed to ensure community safety principles are built into proposals for new development. This priority requires the City Council to work with others to reduce crime and the fear of crime

Good design is fundamental in creating usable, sustainable, attractive places and communities that are pleasant to be in. Taking into account community safety and how the users of the environment will behave and feel in a particular place is a key element of good design. This includes doing the utmost to ensure the safety of the community by using good design to reduce the opportunities for crime and to create positive places where people are safe and feel safe.

This Supplementary Planning Document (SPD) outlines the Council's planning policy approach to designing safer places in Gloucester. It forms part of the emerging Local Development Framework (LDF) for the City.

The purpose of this SPDis to guide the design of residential developments in a way that improves the safety and security of people, their homes, locality and the whole city. The eight main principles identified in this document are adapted from recent government guidance and should be applied to all new residential developments. The principles identified in this guide can also be used as a tool in the redesign of existing areas throughout the city. This document is intended to guide architects, developers, landscape architects and urban designers in the public and private sector.

This SPD has been subject to two periods of public consultation, and in both cases has been revised to take account of the responses received. This is set out in the associated response reports.

This SPD has been adopted by the Council as 'Interim Supplementary Policy' for the purposes of Development Control.

This SPD will be formally adopted as part of the LDF alongside its 'parent' Development Plan Document (DPD), with any further, necessary amendments made at that stage.

This guide has one overall aim:

To reduce crime and the fear of crime through good design.

This aim is carried forward in eight principles adapted for use in the city from 'Safer Places - The Planning System and Crime Prevention' produced on behalf of the Office of the Deputy Prime Minister and the Home Office. The eight principles are:

- Routes
- 2. Structure
- 3. Landscape Areas
- Natural Surveillance 4.
- 5. Ownership of place
- 6. **Security Measures**
- 7. Activity
- Management and Maintenance 8.

Chapter 1 Routes

Routes between places should be direct and clearly structured so that the user can easily see where the route leads. Users should ideally always be able to see their destination, and where possible footpaths should be created so that there are no corners or awkward turns which can reduce visibility and create potential hiding places.

On longer routes, using landmarks to define the route is one way of helping people understand where they are and where they will end up. Landmarks can be anything from key buildings, public art or significant trees. A number of landmarks creating a series of vistas may be appropriate to create an interesting legible route. In some cases, particularly on longer routes, or those that cross with other paths, signage may be required. This should be consistent with the City Council's existing signage designs in order to contribute to creating an overall feeling of place and continuity across the city.

Routes through a place must always be **necessary** so that they link uses or places of activity. Whilst the City Council would like to ensure that developments are permeable and people have choices in the routes that they take, creating an excessive number of routes is unacceptable.

Having a large number of routes reduces the potential footfall on the key routes. Excessive, underused routes are not only left susceptible to crime and vandalism but the lack of inactivity is also likely to cause a feeling of unease amongst the few people who may use them.

Footpaths should be wide enough to create a feeling of openness, which will promote a feeling of safety by allowing people to pass each other confidently. They should also be **overlooked** by the habitable rooms of nearby properties. Any vegetation should be kept low to maximise the benefits of overlooking and to prevent the creation of potential hiding places.

To create a feeling of safety and to promote use whilst deterring crime after dark, routes should always be well lit and well maintained. Plans for how this will be accomplished should be submitted as part of a planning application.



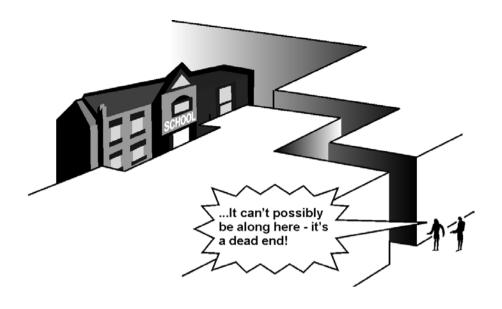
Inactive frontage with limited natural surveillance creating an unattractive route with a poor sense of ownership or feeling of safety.



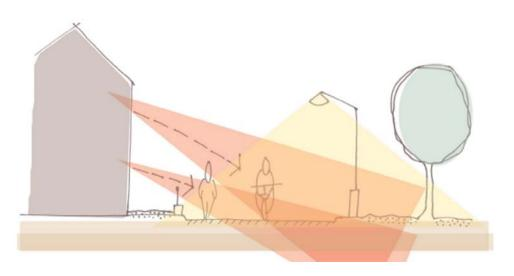
and is very narrow and enclosed by the solid walls and the overgrown planting. It is also not possible to see where the route leads. This route creates opportunities for crime and anti social behaviour and is likely to increase the perceived fear of crime by its design to those who choose to use it.



This unattractive footpath link has limited opportunities for natural surveillance, is too narrow, and has an awkward turn at the top. As such it provides opportunities for crime and anti social behaviour.



This footpath link benefits from natural surveillance and is well lit without causing unnecessary glare to the adjacent residential properties. The footpath is wide enough to allow for confident and safe passing, and planting has been set back from the footpath edge so that it does not create the potential for hiding places.



"Routes between places should be direct and clearly structured so that the user can clearly see where the route leads."



A user-friendly, well-lit footpath link with houses overlooking it and clear views through.



A more natural link, well overlooked, with vegetation kept back from the edge of the path.

Creating attractive pedestrian routes has an important role in promoting sustainable modes of transport as a real alternative to the private car.

The City Council will encourage:

- Direct and legible routes
- The use of landmarks and vistas
- Wide footpaths
- Natural surveillance over all routes
- Signage where appropriate
- Liahtina
- Appropriate maintenance plans to be submitted with planning applications
- Well designed planting schemer

The City Council will discourage:

- Footpaths which create potential hiding places
- Routes that are indirect
- Illegible routes where it is not clear where they lead
- Footpaths that are enclosed and claustrophobic
- **Alleyways**
- **Unnecessary and excessive** numbers of routes
- Footpaths which are unlit
- (Excessive) planting likely to overgrow paths or obscure views

Chapter 2 Structure

The structure of a space is a crucial element in creating a feeling of safety and reducing the opportunities for crime. It is important that the environments created are easy to read and interpret by the user so that the place itself sends a clear message about how it should be used. The layout of a place needs to be such that criminal activity and antisocial behaviour is discouraged, whilst positive legitimate activities are encouraged. The key to doing this is to design places that are well structured and active.

Layouts should encourage a sense of **ownership** by providing clear definitions between the public and private spaces. Natural **surveillance** should also be encouraged through the orientation of buildings so that they front on to the public spaces such as streets, parking areas and open spaces. (These issues are discussed in more detail in chapter 3 - Natural Surveillance and chapter 4 -Ownership of Place.)

The best structure for secure residential layout is a perimeter block development where back-toback development can take place ensuring that all frontages face out on to the public spaces and the rear of properties are enclosed and secure. This structure can then, if required be interrupted with short cul-de-sacs to provide a mix of housing layouts and parking options. This can help to balance the visual dominance of the car and provide variety and visual interest to the streetscene. Cul-de-sacs and rear-parking courts should benefit from natural surveillance and should be relatively shallow and short to allow natural surveillance from passers by on the main streets.

Communal areas should be clearly defined and access restricted (physically and/or perceptually) to those who have legitimate reasons for entering the space. Where rearparking courts are required the entrances to these should be clearly defined to create the impression that they are private spaces. This can be achieved through a number of methods including gating, narrowing the entrance, changes in level, changes in surfacing materials or the careful positioning of internal residential properties.

Buildings that are located on a corner or on the end of a row should be specially designed to 'turn the corner' to address each side with a well-designed frontage that includes windows to allow surveillance. Ideally a special house or building type should be introduced for these key locations rather than the compromise of adding a window in an otherwise blank gable.

The City Council will seek to ensure that street furniture is **robust**, well designed and positioned in such a way that it reduces the opportunities for vandalism and anti social behaviour. For example, the potential for seating and congregation should not be encouraged close to cash machines or at the entrances to courtvards, properties or footpaths as it may provide opportunities for criminal or anti social behaviour, or may just simply make users feel uneasy, thereby increasing their perceived fear of crime. Street furniture and trees should also be carefully positioned away from property boundaries where they may be used to assist climbing over boundary fences.



Inactive frontage with limited natural surveillance creating an unattractive route with a poor sense of ownership or feeling of safety.



This parking court does not benefit from internal natural surveillance and the entrance is poorly defined. This clearly has the feeling of a parking area rather than a place in its own right. The paving is the same as that in the public area. This reduces the feeling of this being a private space and will not be as effective in deterring people who have no purpose in entering.

This parking court benefits from having a clearly defined entrance, plenty of potential for natural surveillance and is not overly dominated by cars. It definitely appears and feels more like a 'place' than a car park.



This example of a perimeter block layout interrupted with short parking courts shows how perimeter blocks maximise opportunities for natural surveillance and create active edges on all sides, without creating unnecessary routes.



Blank facades provide an opportunity for vandalism and reduce the opportunities for natural surveillance.



The poor structuring of this layout has resulted in a lack of natural surveillance over the main routes as the housing faces inwards around a large number of cul-de-sacs.



This building has been well designed to turn a corner and face out onto an existing alleyway, providing more opportunities for natural surveillance.



The City Council will encourage:

- Perimeter block layouts with secure back to back development
- Innovative solutions to layout design which protect the rear of properties from exposure to the public realm whilst maximising natural surveillance to the public realm
- Layouts which create a sense of ownership
- Layouts which clearly define public and private areas
- Layouts which promote natural surveillance over public areas
- Structured layouts with necessary potentially well used routes
- **Communal space accessible** from within developments
- **Active Facades**
- Short and straight cul-de-sacs
- Compatible uses
- Well designed and safely positioned street furniture
- Purposely designed buildings which address corner plots

The City Council will discourage:

- Layouts which create blank or inactive facades
- Long deep cul-de-sacs
- Parking courts with limited opportunities for natural surveillance, dominated by cars
- **Unnecessary routes**
- Buildings which do not successfully address corners
- Communal spaces which are not clearly defined
- **Poorly designed street** furniture inappropriately positioned
- Siting incompatible uses adjacent to each other

Chapter 3 Landscape areas

Well-designed streets and spaces are vital to creating successful and safe environments for living and recreation. Making the right choices when planting is particularly important in new development where poor selection can lead to plants overgrowing footpaths and cycleways and blocking natural surveillance from adjacent housing.



Back garden fences, a poor choice of planting and little maintenance has created a secluded and overgrown footpath/cycleway.



A safer route with wide grass verges and clear views under simple tree planting.

The key to good landscape design is simplicity. A simple palette of paving materials for surfacing and a small selection of species for planting can help create high quality spaces, which are easily understood, respected and maintained. In the past, excessive planting has created unmanageable shrubberies, creating unsafe routes and unobserved spaces, where anti-social behaviour can go unseen.

Public Open Spaces will be safe and popular if well designed. However, particular care is needed to ensure that both the design of the open space and the new development around it addresses its needs and takes these main design principles into account.

Careful choice of species is vital when designing planting schemes. Use of native species will be sought wherever possible. In public areas, emphasis on eventual size of plants and on-going maintenance requirements will determine a successful scheme. Simple planting layouts e.g. tree planting in grass, can minimise future maintenance and personal safety issues. Shrub and hedge planting should be used away from paths (with at least a 2m grass verge). Defensive (prickly) planting should be used as a last resort, as a well designed layout should eliminate the need.

Watercourse and maintenance strips are more often than not left as an afterthought in housing schemes. This often results in the creation of narrow strips of maintenance land, which have limited surveillance and a lack of a sense of ownership. Anti-social behaviour and fly tipping can become a problem in such areas.



Lack of thought for watercourse access and maintenance requirements can create neglected strips of land.

Existing watercourses should be carefully integrated into housing lavouts to ensure that they benefit from natural surveillance. Welldesigned watercourses can create an attractive setting for new properties and usually form an excellent wildlife habitat. Well-positioned access points to watercourses will be required, with 24hr access from adopted roads or public land, for maintenance and flood defence.


A good use of such areas is for strategic footpath networks. to provide pleasant and attractive routes (see Chapter 1

- Routes for further guidance). The increased footfall created can help to reduce the potential for anti-social behaviour, by increasing surveillance and activity.

Integrating watercourses into the design can create a pleasant living environment, with opportunities for creating attractive frontages and routes.



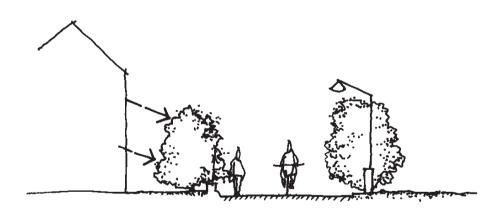




Ill-considered mounding in open spaces can create security and overlooking issues.



Well defined boundaries between public and private space, a well-lit surfaced route and simple planting.



Excessive shrub planting along footpaths and cycleways can lead to plants overgrowing path and reduced natural



Safe, attractive places to play need to be designed into the layout from the outset.

The City Council will encourage:

- New properties facing the open space
- Use of metal railings to clearly define boundaries and routes between public and private space
- Well-positioned and overlooked entrances
- Open and well-lit surfaced paths through the open space
- Carefully sited places for young people and children's play designed in from the start (separate guidance about play area design is available from the city council)
- Minimal use of ground contouring or mounding
- The integration of watercourses into housing layouts to provide safe routes, 24 hour access and ease of maintenance

The City Council will discourage:

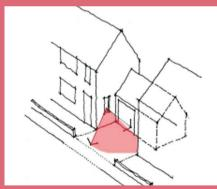
- Back garden fences adjoining open space
- **Undefined boundaries** between public and private
- Unobserved entrances to open spaces
- Dense shrub or hedge planting along routes in open spaces
- Poorly sited play areas, added late into lavouts
- **Excessive earth mounding** in open spaces, especially adjacent to property boundaries

Chapter 4 Natural Surveillance

It is important to maximise the potential for natural surveillance within a development. Natural surveillance not only reduces the opportunities for crime but it also reduces the fear of crime, as users tend to feel more at ease. This can help to promote activity on routes and contributes to creating a sense of place and community. The City Council will encourage architects, designers and developers to be imaginative in how they approach providing opportunities for natural surveillance within the design of their schemes.

The City Council in determining planning applications will seek the provision of the following methods in order to maximise natural surveillance:

A Windows in side gables

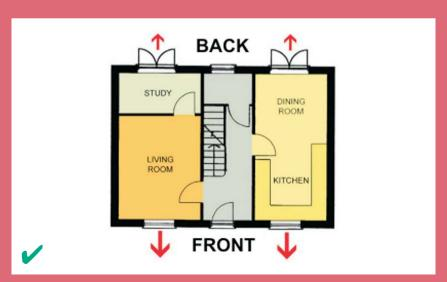


Where there are entrances to parking courts, cul-de-sacs or off-street parking at the side of properties, side gable windows to habitable rooms at ground floor level shall be provided.

(B) Habitable rooms to the front

Internal layout should ensure that the opportunities for natural surveillance are maximised by ensuring that main habitable rooms are located to the front of the property. This common house type can be laid out internally in different ways. The preferred Internal layout as shown below will be encouraged.





© Easy to maintain low or visually permeable boundary treatments



These railings separating the park from the main road and housing opposite, allows for natural surveillance into and out of the park.

D Car Parking in visible **locations**

Mews style flats, with garages to the ground floor like these pictured, create blank facades and do not, on their own, provide adequate surveillance. They can be used successfully if they are used sparingly and benefit from direct natural surveillance from other property types with habitable room windows to the ground floor.







Preferrably parking should be located directly outside of the property to allow it to benefit from natural surveillance. Clearly defined boundaries between public and private spaces are also required.

Windows and Balconies

Integral garages - In this example the garage interferes with and reduces natural surveillance to the street. The presence of a garage in this location also reduces the potential for windows serving habitable rooms facing onto the street.





These town houses have balconies which overlook an area of open space. This works well in this particular location as it maximises the potential for overlooking without resulting in a loss of privacy to other residential properties.



To compensate for the inclusion of an integral garage, and therefore the loss of a potential window to a habitable room, this house has windows in the side gable wall and a bay window which allows for multi directional surveillance.

Chapter 5 Ownership of Place

Defining public and private areas through design sends a clear message about who owns and is responsible for a space and what type of behaviour is appropriate. This can contribute to creating a sense of ownership and a sense of pride in a place. Private spaces give the sense of reduced anonymity to any person who does not have any business being in the space. This psychological affect can help to deter criminal and antisocial behaviour.

Creating a sense of ownership to a place can be done using a variety of techniques appropriate to different scenarios. One of the most commonly used techniques is to create an area of defensible space between public and private land. This can be achieved through the use of a physical barrier between the private and public areas. The barrier must be of an appropriate height and style so that it can be clearly seen through or over from inside and outside of the property.

The creation of a feeling of ownership of place can also be achieved through more subtle psychological barriers. These can include narrowing entrances so that they do not appear as open, creating vertical emphasis with gate posts, changing surface levels or changing surfacing materials. All of

these methods give a sense that one place is different from another and therefore a different set of behavioural rules apply.

Every space in a development must have a function and purpose that is clearly defined through its design. The City Council will not accept designs that leave areas of unnecessary space, which will appear 'unclaimed' or have no clear purpose or function.

"The design of places needs to encourage people to take a sense of responsibility towards their neighbourhood. Without a clear sense of ownership by the community, anti social behaviour can go unchallenged even where it is seen".

This area suffers from not only a lack of natural surveillance but it also lacks a sense of ownership and purpose. These 'unclaimed' spaces will be discouraged.





In this develpment railings have been successfully used to clearly define the public and private spaces whilst allowing for natural

The City Council will encourage:

- Clear definitions between the public and private realms
- **Boundary treatments which** allow for visual penetration
- Innovative thinking around the creation of psychological barriers

The City Council will discourage:

- The creation of areas of 'unclaimed' space
- Area with no clear purpose or function
- **Developments which do not** contribute to creating a sense of ownership
- Tall solid barriers (including planting) between spaces which do not allow visual penetration

In this development railing have been used to create defensible space to individual properties. A semi-private communal space has been created in front of the houses which has different surfacing material to the rest of the development. This space feels as though it belongs to the surrounding houses and is likely to be well looked after by the residents.



Chapter 6 Security Measures

The City Council will encourage developers to consider incorporating security measures from the outset to make unlawful entry to properties as difficult as possible. Providing security measures to the new home owners can often be a positive selling point and can help save money in the future.

All windows, doors and locks should be installed to the appropriate technical standards for building security. These are available from the Secured by Design Initiative. some of which are listed below. Guidance is also available from the Gloucestershire Constabulary and the Gloucester Crime and Disorder Reduction Partnership. Details of which can be found at the back of this document.

A common sense approach is needed and the following points, adapted from Secured by Design, should be considered:

Doors

Glazed panels or spyholes (no higher than 1500mm) should be provided to allow residents to see callers without opening the door.

Glazed panels on doors should be beaded internally, so they cannot be removed from outside.

Locks should be positioned away from weak joints in the door and a minimum of 400mm away from letter boxes.

The main lock to front and rear entrance doors should be a Five Lever Mortice to BS 3621/80.

Barrel bolts can be used to offer additional security in front doors (the top bolt should be fixed no higher than 1500mm).

Additional locking on back doors should allow for easy escape in emergencies, therefore systems that do not need keys are the best options.

Front doors should be made of VPP (Vandal Proof Plv) or robust timber and should be a minimum of 44mm in thickness. The doors should comply with BS/8220 Part 1 1986 and NHBC Standards.

Plywood panels in doors should have a minimum thickness of 9mm.

Glazed panels in or adjacent to front doors should be laminated. to a minimum of 7.5mm thickness for security (6.4mm minimum recommended for safety).

Where doors open outwards, a rebate stop should be used; either shaped or glued and pinned to the main part of the doorframe.

Three hinges supplemented by hinge bolts should be used on doors which open outwards.

Door chains or door limiters should be installed on front doors.

Inter-connecting doors that serve the house from a garage should be designed to the same standard as front doors.

Windows

French windows should have the same standard of security as back doors.

Sliding patio doors should always be glazed with laminated glass. they should be fitted with an

Anti-lift device and should have a minimum of three point locking.

Priorities

The rear kitchen is the most common point of entry in domestic burglary, followed by other ground floor rear windows. If resources are limited, the following priorities for additional security measures to windows should be made to:

- 1. The rear kitchen windows.
- 2. Other ground floor rear windows.
- 3. Ground floor front windows.
- 4. Vulnerable first floor windows. ie those above flat roofs and porches.

Construction

Construction should comply with British Standard PAS 011. Windows must be securely fixed to the surrounding structure at a minimum of 600mm centres. preferably at least two points per side including head and sill.

External beading should not be relied upon to secure windows as it can easily be removed.

Laminated glazing should be used in locations within reach of internally operated door locks.

Locking

All accessible windows, that is to say ground floor windows or those accessible from drainpipes or flat roofs, should be fitted with window locks. The most convenient locks are those that either automatically lock when the window is closed or push to lock and key to open. They operate on the principle of frame to frame fastening and in the case of large casement type windows it can be the case that

two locks are required at each extremity.

Window restraints and cam openers can also increase security by restricting opening to a few inches. This allows ventilation without enabling the opportunity for someone to climb through. They can also act as a second lock should an attempt be made to force the window.

Window security should comply with BS 8220.

Gates

- 1. Gates which permit views through are best along alleyways. They should be lockable, and their design should not provide foot and hand grips that can make climbing over them easy.
- 2 .Gates to the side of detached and semi detached properties that are used to secure the rear gardens should be lockable from the private side of the gate and should be solid to restrict views of the private space.
- 3. Gates should be set at the front building line in a substantial frame and allow the potential for surveillance. The boundary wall or fence should be of comparable
- 4. Consideration should also be given to the potential need for emergency escape to a safe place, and access for the fire brigade in case of fire.

Chapter 7 Activity

Active places, where a variety of people are around at a variety of times, help to create a feeling of safety for other users. It also reduces the potential for crime, as there are increased levels of natural surveillance.

In residential developments it is important to encourage a mixed **community** by providing a variety of house types and tenures. This will help to ensure that the area has variety and vitality that will help to create activity at various times throughout the day. The city council will encourage developers to demonstrate how they have considered and intend to provide for the varied residents of Gloucester and their needs. This will include considering lifestyle, age, mobility and ethnicity.

Routes around residential development should be designed to maximise their use as discussed in chapter 1. This can be achieved through ensuring that routes are necessary and link places of activity, to ensure maximum use/footfall on key routes.

Appropriate land uses can also increase activity. On residential schemes these are likely to be play space, open space, or local centres.

To maximise the potential for activity it is crucial that the proposed residential development is fully integrated in to the existing surrounding area.


If apartments are proposed, the City Council will encourage individual flats to have their own entrance at the front of the property. Communal entrances should be avoided wherever possible as they often suffer from a distinct lack of a sense of ownership and can pose future maintenance problems and security issues. It is preferable that every property has its own front door. **Individual entrances** not only improve the sense of ownership but also increase activity across the frontage.

Entrances to properties should be in visible locations and should not create alleyways or potential hiding places.

"Active places are safer places."

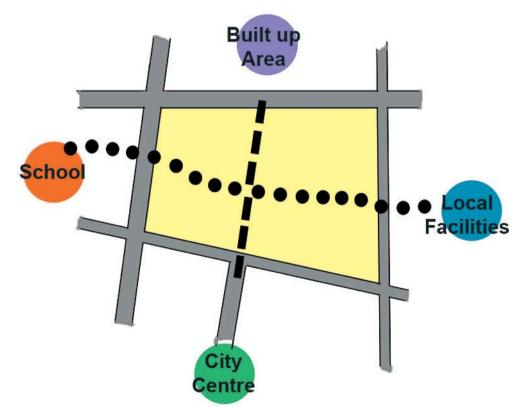


This structure is dominated by cul-de-sacs off a main spine road. This layout creates an unnecessary number of back footpaths which reduces the footfall and activity on the key routes. The houses do not address the back footpaths, resulting in a lack of natural surveillance. The layout is not fully integrated to its surroundings and bears no resemblance to the historic street patterns of Gloucester. As such this development has a lack of identity and could be any place any where.



A variety of homes for a variety of people – accommodating a mixed community and providing for their needs. Developers shall consider current demographics and trends.

New developments need to link in to the existing street layout and to existing local facilities to promote necessary active routes.



The City Council will encourage:

- A variety of homes for a variety of people
- Designing in the potential for mixed robust communities
- Active, necessary routes that benefit from natural surveillance
- Integrated developments which link to existing sites and to places of activity/local facilities
- Individual entrances to apartments
- · Entrances in visible safe locations
- Good quality routes which promote the use of sustainable modes of transport

The City Council will discourage:

- Developments which encourage the creation of mono-cultures
- Communal entrances particular to ground floor properties
- Entrances which are not visible from the street

In this recent development the ground floor apartments have all been provided with their own entrances, protected by an area of defensible space. This has helped to promote activity on this front elevation.



Chapter 8 Management and Maintenance

Thought and care needs to be given to the practical management and maintenance issues of residential areas. Good design can help to create a sense of place which will ultimately encourage residents to take pride and ownership of their environment. The visual attractiveness of a place can be damaged through poor management and maintenance. People use the environments around them to help them form their own sense of identity. If a place looks uncared for then the behaviour of the users of that place will begin to reflect this possibly leading to further degradation. Developers will be encouraged to design in elements that make the management and maintenance of a place easier for residents, the relevant local authority or any third party management companies appointed.

The city council will encourage developers to use robust materials that will not create unnecessary short-term maintenance problems. For example walls and railings tend to last longer than fence panels. They are also more difficult and expensive to replace, and therefore homeowners tend to leave them in place longer. This helps to preserve the character of the development and preserve the safety principles that have been built in. Developers will be required to demonstrate to the City Council where each property will store its wheelie bin and recycling facilities.

The bins and boxes should always be kept in a secure place appropriately located so that they cannot be used to gain access onto or over built structures. The design of bin and recycling storage is particularly important if the bins are to be located on the front elevation where they could have a negative affect on the visual attractiveness of an area. Bin and recycling storage needs to comply with current Building Regulations and consideration needs to be given to collection procedures. Developers should also have regard to the Council's publication, 'Gulls - How to stop them nesting on your roof'.

Planting should be set back from footpaths and routes where it may provide the potential for hiding places. Where planting is located at the front of properties or on the edges of open spaces it should be kept low so that it does not reduce the potential for natural surveillance. Developers will be encouraged to use slow growing or dwarf varieties of plants to prevent this problem.



Even well maintained hedges can create problems if the wrong choice of species is selected.



A well-chosen and maintained hedge (with railings) still allows informal surveillance of the street.

The City Council is determined to ensure that appropriate **street** lighting is provided to public and private areas on all residential developments. Appropriate lighting can increase perceived safety and deter crime. Lighting should be carefully designed to ensure that it does not create inappropriate levels of glare to the highway users and pedestrians or contribute to excessive light pollution. It is also important that lighting is positioned so that it does not create shadows. and the light should be white to make it easier to clearly identify colours should a crime be reported.

British Standard BS5489 provides quidance on appropriate light levels in various areas. The City Council will encourage imaginative, energy efficient, sustainable solutions to all lighting schemes.

Graffiti can occur particularly on blank facades and walls or on routes that suffer a lack of natural surveillance or minimal usage. In all cases graffiti should be removed quickly and neatly. If a particular wall becomes a reoccurring problem,

replacing it with railings or painting it with an anti graffiti paint should be considered. Involving the local community, particularly young people, in the design process, may help to address the source of the problem. In private courtyard or communal areas, a management company should be set up to ensure that lighting, locks on communal doors and gates are maintained appropriately from first occupation.



In this example the hedge used to define the public and private space has not been maintained at a low level and now obscures the sight lines between the house and the street. This ultimately reduces the opportunities for natural surveillance, increase the fear of crime and the opportunities for crime.



Inactive edges and poor maintenance of this area has resulted in this wall becoming increasingly problematic. If graffiti is not dealt with swiftly others will quickly add to it.



In this development adequate thought was not given to bin storage. As a consequence the bins and recycling facilities permanently clutter the streetscene.



These gates have been used to conceal a bin storage area and provide security to an external staircase however they have not been properly managed or maintained and there is a limited sense of ownership. They are consequently left open creating an unattractive streetscape and compromising security.



Well designed and integrated bin storage.



natural surveillance, have been constructed to a height which screens the wheelie bin. The addition of these lockable gates provides extra security, and solidity to the build line.

The City Council will encourage:

- Good design which promotes the creation of a sense of place
- **Design which encourages** residents to take pride in their <u>environments</u>
- The use of low maintenance robust materials
- Appropriate street lighting to public and private spaces
- Imaginative solutions to lighting schemes which comply to British Standards
- Well designed and positioned secure bin storage and recycling facilities
- **Planting schemes which** take account of public safety
- Management plans to be submitted with planning applications

The City Council will discourage:

- · Layouts which result in the creation of blank facades which are prone to vandalism
- The use of low quality materials with short life expectancy
- Lighting schemes which create excessive glare to highway users or to residential properties
- · Lighting schemes which create unnecessary shadows
- Layouts which do not successfully accommodate wheelie bins and recycling facilities in appropriate, well designed, secure locations
- Planting schemes and varieties that will restrict the potential for future natural surveillance

Useful Contacts

Gloucestershire Constabulary (Police Architectural Liason Officer)

01452 335241/335324 Tel:

For advice on architectural design for new development and refurbishment

schemes.

Gloucester Crime and Disorder Reduction Partnership

75 - 81 Eastgate Street Gloucester, GL1 1PN.

01452 396984 Tel: Fax: 01452 396994

Email:cdpartnership@gloucester.gov.uk

Gloucester City Council

North Warehouse, The Docks

Gloucester, GL1 2EP. 01452 522232 Tel: 01452 396140 Fax:

Email:heretohelp@gloucester.gov.uk Website: www.gloucester.gov.uk

Development Control

01452 396776 Fax: 01452 396779

Email: development.control@

gloucester.gov.uk

For advice on planning applications and pre-application enquiries

Building Standards and Control

Tel: 01452 396771 Fax: 01452 396763 Email: buildingcontrol@

gloucester.gov.uk

For advice on building regulations

Policy, Design & Conservation

Team

Tel: 01452 396823 Fax: 01452 396668

Email: pdc@gloucester.gov.uk For advice on landscaping, architecture, conservation and

urban design

Community Safety Officer

01452 396990 Tel:

Email: SarifR@gloucester.gov.uk

All maps based upon the Ordnance Survey mapping with the permission of the Controller of Her Majesty's Stationery Office © Crown copyright. Unauthorised reproduction infringed Crown Copyright and may lead to prosecution or civil proceedings. © Gloucester City Council.

English

If you have problems understanding this in English please contact:

Tapestry Translation Services.

Tapestry Translation Services, Corporate Personnel Services, Herbert Warehouse, The Docks, Gloucester Gl1 2EQ.

Tel No: (01452 396909)

Urdu

اگرآپ کوبیانگریزی میں بھتے میں مشکل پیش آتی ہے تو براہ مہر یانی یہاں رابطہ قائم کریں: ٹاپسٹری ٹرانسلیفن سروی، کور پریٹ پرش سروسز، ہربرے ویئر ہادی، دکی ڈاکس، گلوسٹر تی ایل 1 2 ای کیو ٹلیفون : 396928 (01452)

Gujurati

તમોને જો આ ઇંગ્લીશમાં સમજવામાં તકલીફ પડતી હોય તો મહેરબાની કરીને નીચેની જગ્યાએ સંપર્ક સાંઘશો : દેપિસ્ટ્રિ ટ્રાન્સલેશન સર્વીસ, કોર્પોરેંદ પર્સનલ સર્વીસીસ, હરબર્દ વેરહાઉસ, ઘ ડૉક્સ, ગ્લોસ્ટર, જીએલર શ્ર્કકયુ. દેલીકોન નંબર : (૦૧૪૫૨) ૩૬૬૯૦૯

Thinese

如果你對明白這些英文有困難的話,請聯絡 達意處翻譯服務 共同人事服務部 何畢貨倉 告羅士打

電話: (01452) 396926

Bengali

ইংরেজী ভাষায় এটা বুঝতে আপনার সমস্যা হলে, দয়া করে নিচের ঠিকানায় যোগাযোগ করুন: ট্যাপেস্ট্রী ট্যাশলেশন সার্ভিস করণোরেট পার্সোনেল সাভিসেস্ হারবার্ট ওয়্যারহাউস, দা ডকস্ প্লস্টার ডিএল্১ ২ইকিউ টেলিকোন নম্বর: (০১৪৫২) ৩৯৬৯০৯

Gloucester City Council

Claire Haslam
Policy, Design
& Conservation
Herbert Wareho

licy, Design F 01452 396668 Conservation

Herbert Warehouse The Docks

Gloucester GL1 2EQ

E claire.haslam@gloucester.gov.uk

Minicom 01452 396161 www.gloucester.gov.uk

T 01452 396847