

Development Control Gloucester City Council PO Box 3252, Gloucester, GL1 9FW 01452 396396 development.control@gloucester.gov.uk www.gloucester.gov.uk/planning

Householder Application for Planning Permission for works or extension to a dwelling

Town and Country Planning Act 1990 (as amended)

Publication of applications on planning authority websites

Please note that the information provided on this application form and in supporting documents may be published on the Authority's website. If you require any further clarification, please contact the Authority's planning department.

Site Location

Disclaimer: We can only make recommendations based on the answers given in the questions.

If you cannot provide a postcode, the description of site location must be completed. Please provide the most accurate site description you can, to help locate the site - for example "field to the North of the Post Office".

Number	66
Suffix	
Property Name	
Address Line 1	
Cheltenham Road	
Address Line 2	
Address Line 3	
Gloucestershire	
Town/city	
Gloucester	
Postcode	
GL2 0LX	

Description of site location must be completed if postcode is not known:

Easting (x)	Northing (y)
385070	219245
Description	

Applicant Details

Name/Company

Title

Mr & Mrs

First name

Surname

White

Company Name

Address

Address line 1

66 Cheltenham Road

Address line 2

Address	line	3
Audiess	mile	J

Gloucestershire

Town/City

Gloucester

Country

Postcode

GL2 0LX

Are you an agent acting on behalf of the applicant?

⊘ Yes ○ No

Contact Details

Primary number

Secondary number

Email address

Agent Details

Name/Company

Title

First name

Surname

Anderson

Company Name

Anderson Architecture

Address

Address line 1

xlea	
ess line 2	
Idynap Lane	
ess line 3	
berley	
n/City	
oud	
ntry	
defined	
code	
5 5BA	

Contact Details

Primary number

***** REDACTED ******

Secondary number

Fax number

Email address

***** REDACTED ******

Description of Proposed Works

Please describe the proposed works

PROPOSED EXTENSIONS, INTERNAL ALTERATIONS & GARAGE ALTERATIONS

Has the work already been started without consent?

⊖ Yes ⊘ No

Materials

Does the proposed development require any materials to be used externally?

⊘ Yes ○ No

Please provide a description of existing and proposed materials and finishes to be used externally (including type, colour and name for each material)

Type: Walls

Existing materials and finishes: Brickwork & Render

Proposed materials and finishes: Brickwork & Render to match existing

Type: Roof

Existing materials and finishes: Tiles

Proposed materials and finishes: Tiles to match existing

Type: Windows

Existing materials and finishes: UPVC

Proposed materials and finishes: UPVC to match existing Are you supplying additional information on submitted plans, drawings or a design and access statement?

⊘ Yes ⊖ No

If Yes, please state references for the plans, drawings and/or design and access statement

1889/02 & 04

Trees and Hedges

Are there any trees or hedges on the property or on adjoining properties which are within falling distance of the proposed development?

⊖ Yes

⊘No

Will any trees or hedges need to be removed or pruned in order to carry out your proposal?

() Yes

⊘ No

Pedestrian and Vehicle Access, Roads and Rights of Way

Is a new or altered vehicle access proposed to or from the public highway?

⊖ Yes

⊘No

Is a new or altered pedestrian access proposed to or from the public highway?

⊖ Yes

⊘No

Do the proposals require any diversions, extinguishment and/or creation of public rights of way?

() Yes

⊘No

Parking

Will the proposed works affect existing car parking arrangements?

⊖ Yes ⊘ No

Site Visit

Can the site be seen from a public road, public footpath, bridleway or other public land?

() Yes

⊘No

If the planning authority needs to make an appointment to carry out a site visit, whom should they contact?

⊘ The agent

O The applicant

O Other person

Pre-application Advice

Has assistance or prior advice been sought from the local authority about this application?

⊖ Yes ⊘ No

Authority Employee/Member

With respect to the Authority, is the applicant and/or agent one of the following:

- (a) a member of staff
- (b) an elected member
- (c) related to a member of staff
- (d) related to an elected member

It is an important principle of decision-making that the process is open and transparent.

For the purposes of this question, "related to" means related, by birth or otherwise, closely enough that a fair-minded and informed observer, having considered the facts, would conclude that there was bias on the part of the decision-maker in the Local Planning Authority.

Do any of the above statements apply?

⊖ Yes

⊘ No

Ownership Certificates and Agricultural Land Declaration

Certificates under Article 14 - Town and Country Planning (Development Management Procedure) (England) Order 2015 (as amended)

Please answer the following questions to determine which Certificate of Ownership you need to complete: A, B, C or D.

Is the applicant the sole owner of all the land to which this application relates; and has the applicant been the sole owner for more than 21 days?

⊘ Yes

⊖ No

Is any of the land to which the application relates part of an Agricultural Holding?

⊖ Yes ⊘ No

Certificate Of Ownership - Certificate A

I certify/The applicant certifies that on the day 21 days before the date of this application nobody except myself/ the applicant was the owner* of any part of the land or building to which the application relates, and that none of the land to which the application relates is, or is part of, an agricultural holding**

* "owner" is a person with a freehold interest or leasehold interest with at least 7 years left to run.

** "agricultural holding" has the meaning given by reference to the definition of "agricultural tenant" in section 65(8) of the Act.

NOTE: You should sign Certificate B, C or D, as appropriate, if you are the sole owner of the land or building to which the application relates but the land is, or is part of, an agricultural holding.

Person Role

The ApplicantThe Agent

Title

Mr & Mrs

First Name

Surname	
White	
Declaration Date	
11/03/2022	

Declaration made

Declaration

I / We hereby apply for Householder planning permission as described in this form and accompanying plans/drawings and additional information. I / We confirm that, to the best of my/our knowledge, any facts stated are true and accurate and any opinions given are the genuine options of the persons giving them. I / We also accept that: Once submitted, this information will be transmitted to the Local Planning Authority and, once validated by them, be made available as part of a public register and on the authority's website; our system will automatically generate and send you emails in regard to the submission of this application.

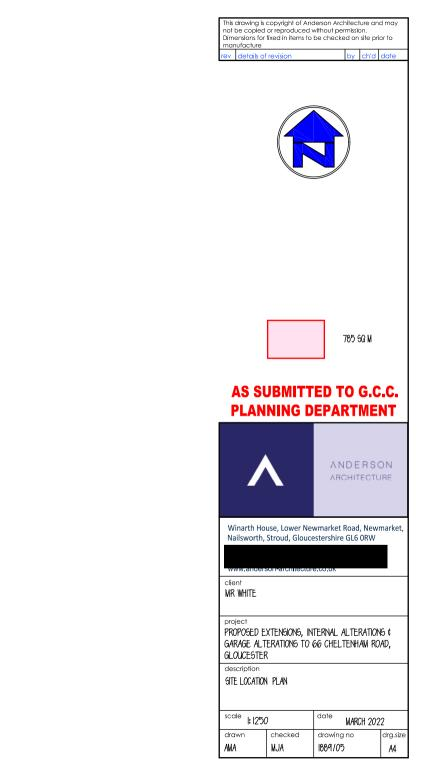
✓ I / We agree to the outlined declaration

Signed

Matthew Anderson

Date

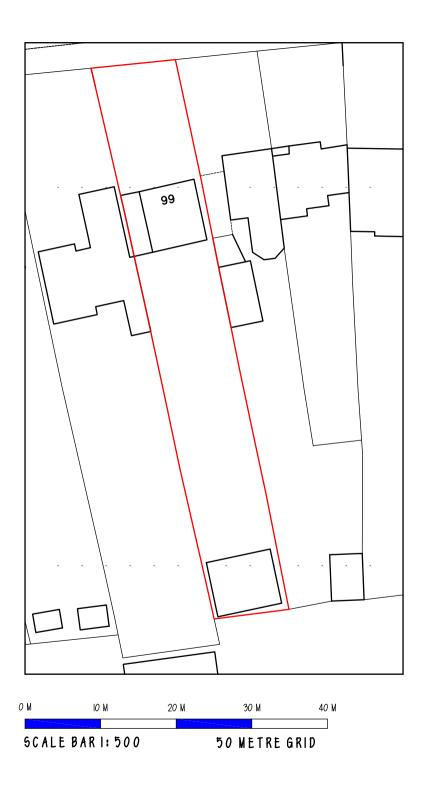
11/03/2022

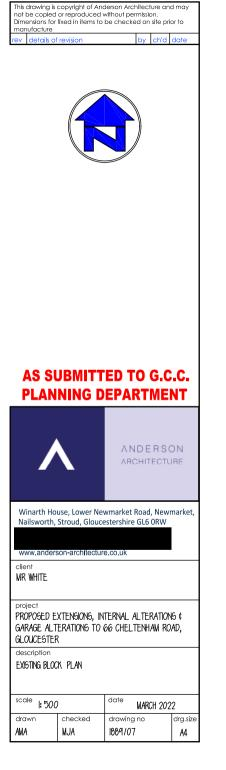


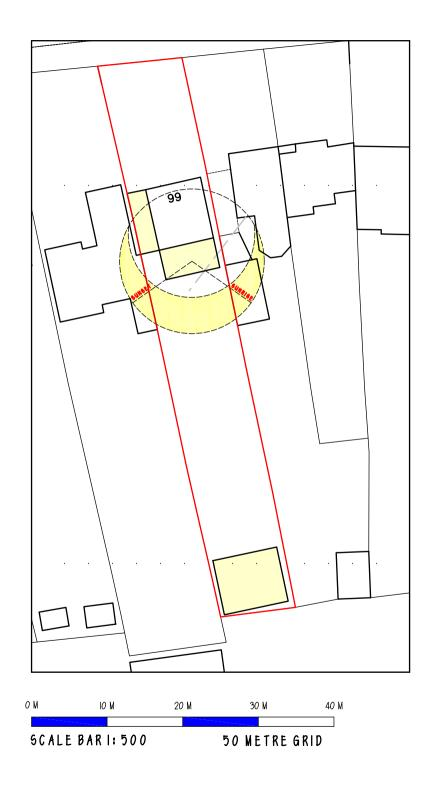




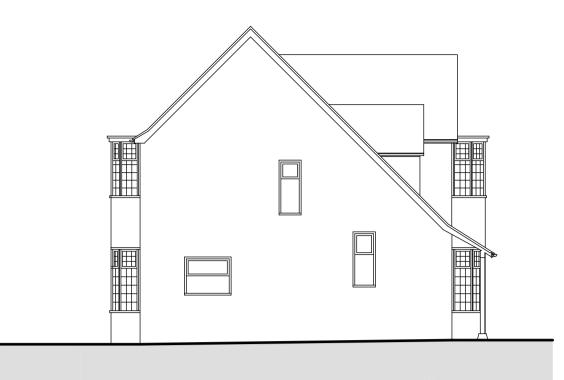
SCALE BAR I: 1250 50 METRE GRID



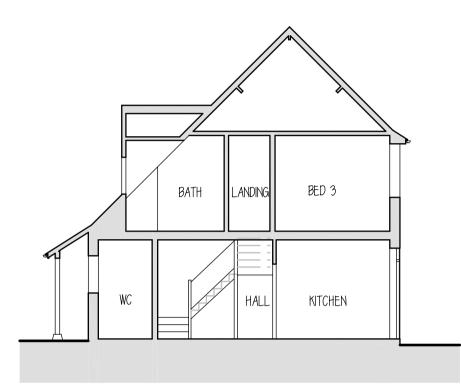




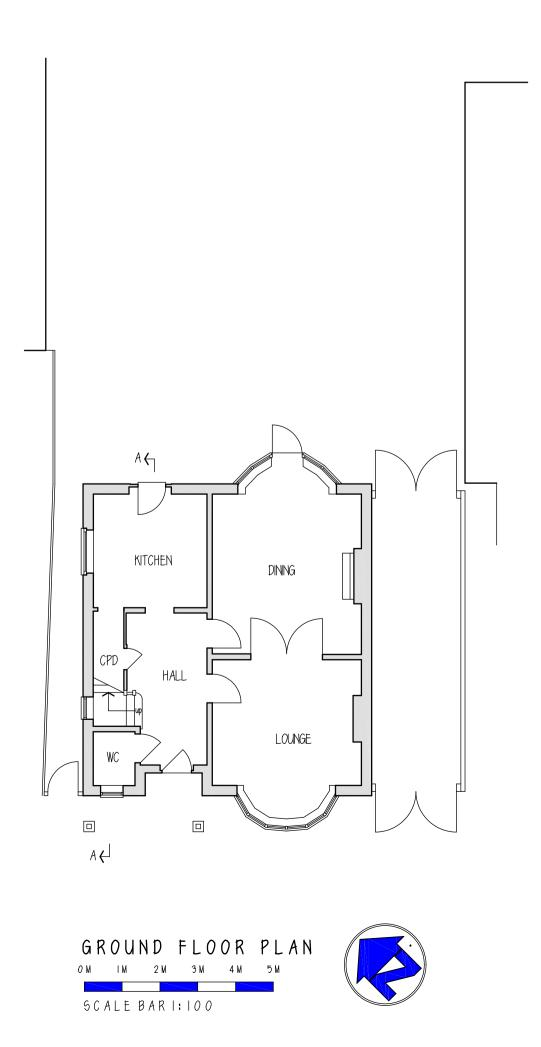


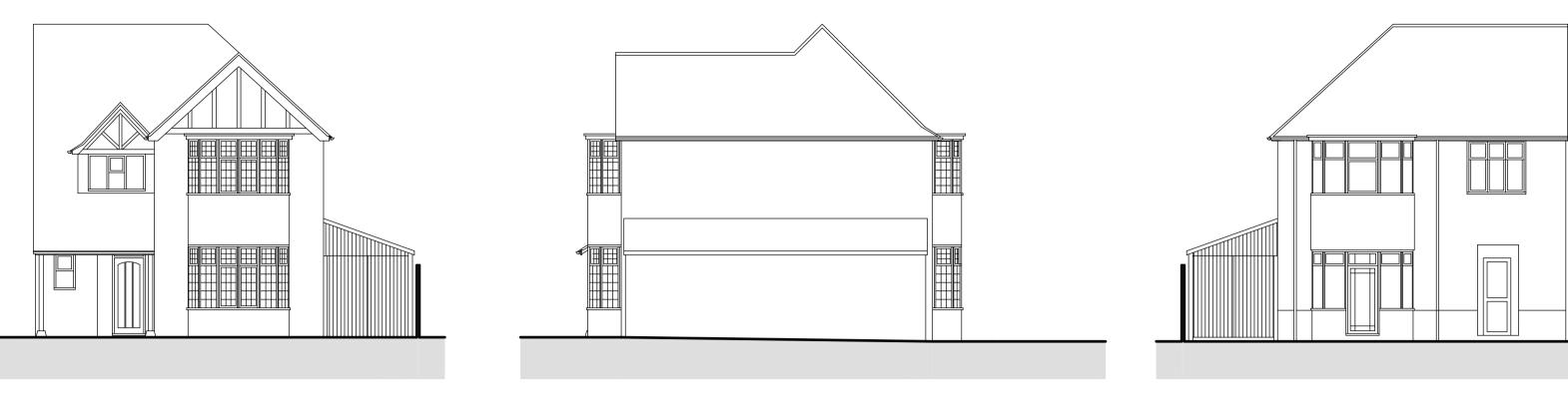


NORTH EAST ELEVATION

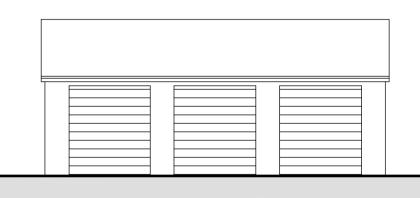


SECTION A-A

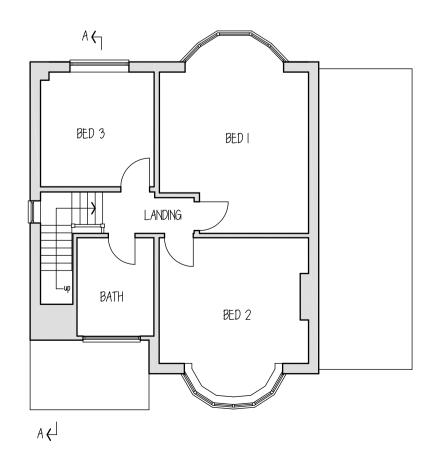




NORTH WEST ELEVATION



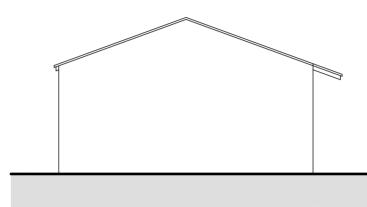
NORTH WESTELEVATION




FIRST FLOOR PLAN

SOUTH WEST ELEVATION

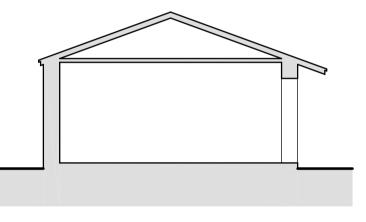
SOUTH EAST ELEVATION



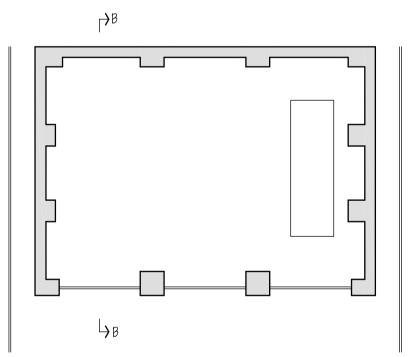
SOUTH WEST ELEVATION




SOUTH EAST ELEVATION

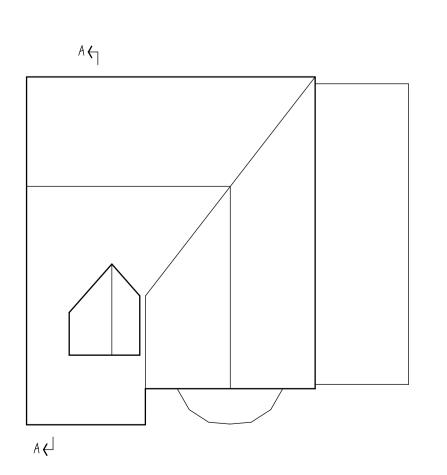


SECTION B-B



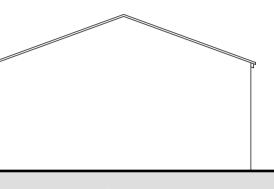
GARAGE FLOOR PLAN





ROOF PLAN

not l	This drawing is copyright of Anderson Architecture and may not be copied or reproduced without permission.				
Dimensions for fixed in items to be checked on site prior to manufacture					
rev	details of revision	by	ch'd	date	



NORTH EAST ELEVATION

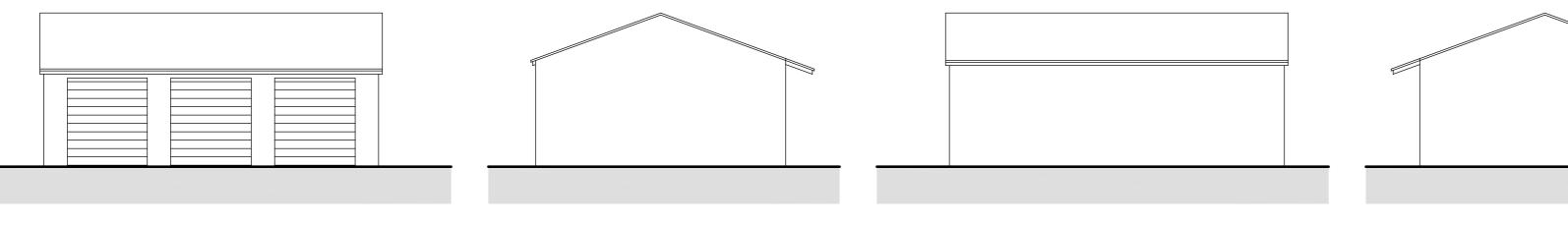
₽B

Ьв

GARAGE ROOF PLAN

AS SUBMITED TO G.C.C. **PLANNING DEPARTMENT**

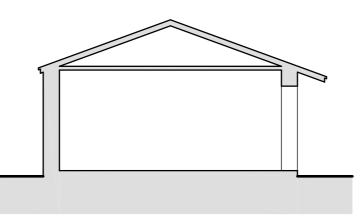




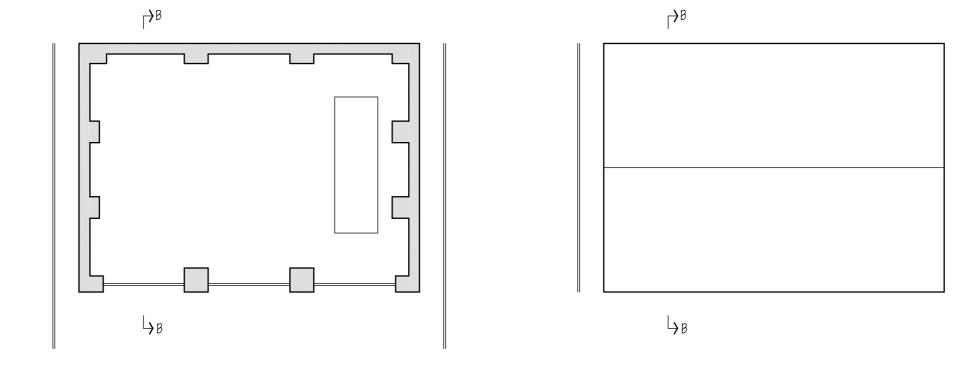
NORTH WEST ELEVATION

SOUTH WEST ELEVATION

SOUTH EAST ELEVATION



SECTION B-B



GARAGE FLOOR PLAN

GARAGE ROOF PLAN

This drawing is copyright of Anderson Architecture and may not be copied or reproduced without permission. Dimensions for fixed in items to be checked on site prior to manufacture

ev details of revision

by ch'd date

NORTH EAST ELEVATION

AS SUBMITED TO G.C.C. **PLANNING DEPARTMENT**



ANDERSON ARCHITECTURE

Winarth House, Lower Newmarket Road, Newmarket, Nailsworth, Stroud, Gloucestershire GL6 0RW

www.anderson-architecture.co.uk

client

MR WHITE

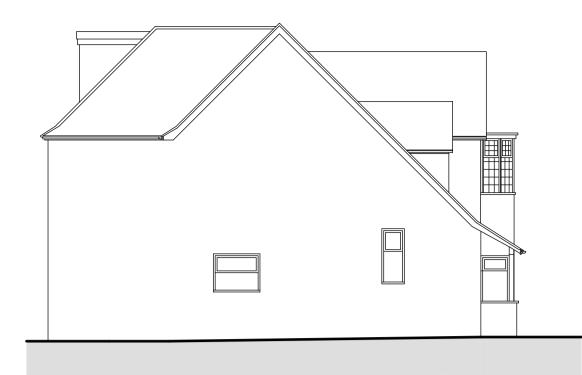
project

PROPOSED EXTENSIONS, INTERNAL ALTERATIONS \$ GARAGE ALTERATIONS TO 66 CHELTENHAM ROAD, GLOUCESTER

description

EXISTING - GARAGE FLOOR PLANS, ROOF PLAN, ELEVATIONS & SECTIONS

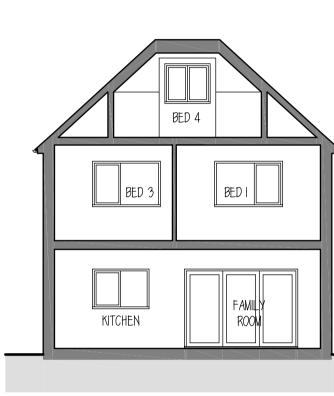
^{scale} : 100		date AUGUST 2021		
drawn	checked	drawing no	drg.size	
AMA	AMA	1889/03	A2	



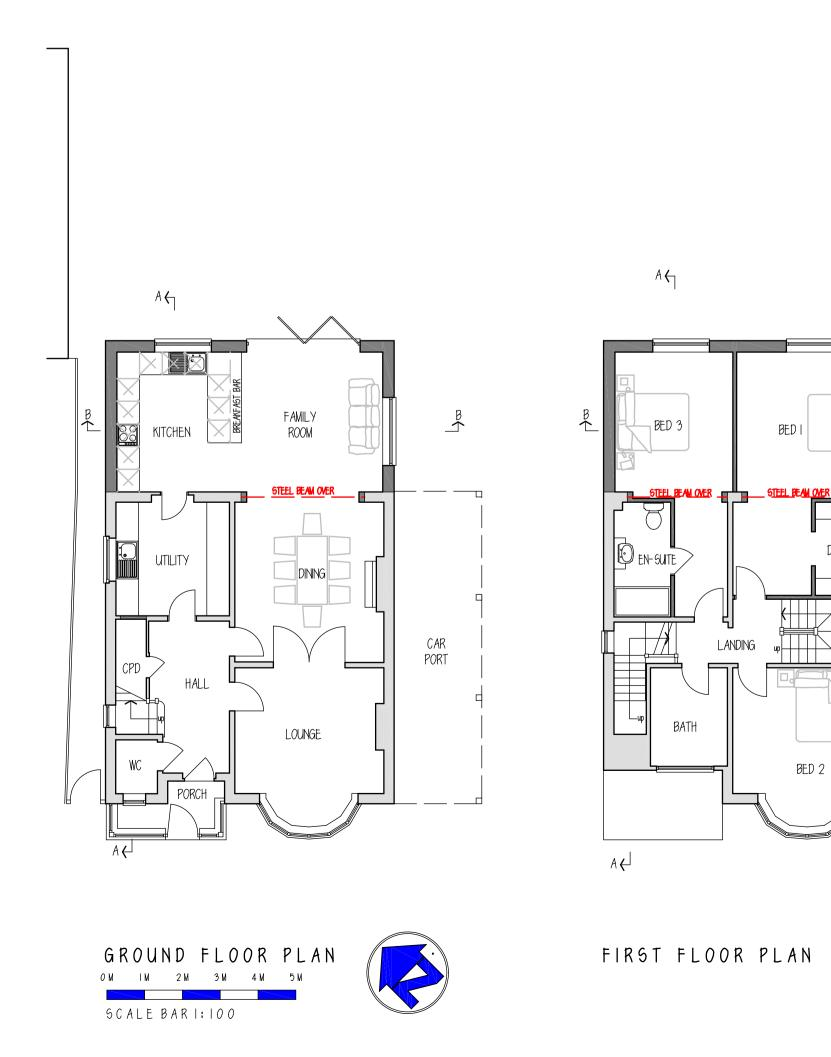


NORTH EAST ELEVATION

NORTH WEST ELEVATION



SECTION B-B

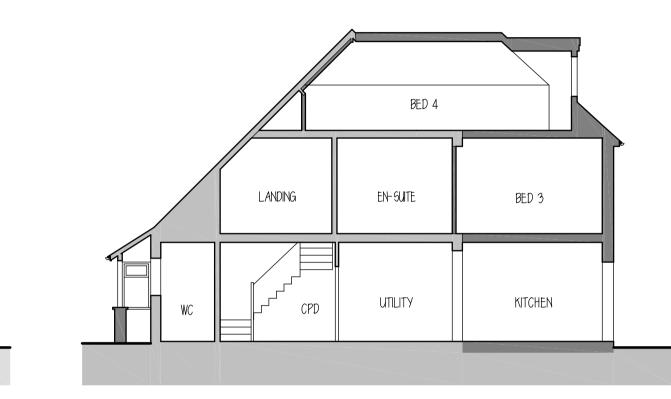




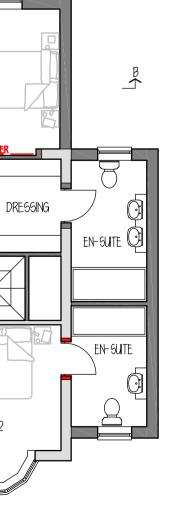


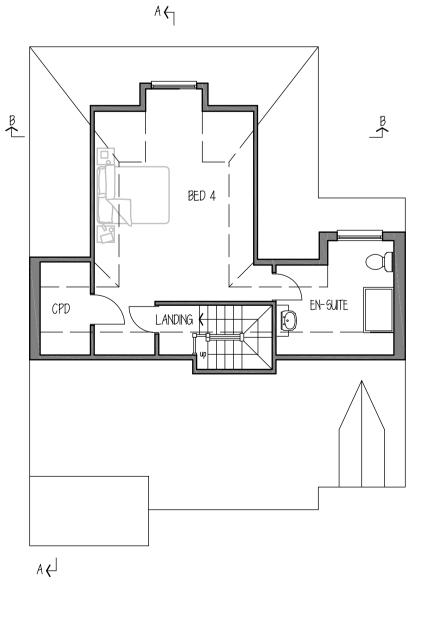


SOUTH WEST ELEVATION

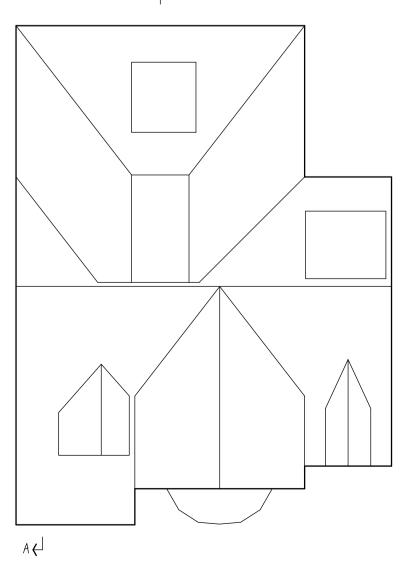


SECTION A-A









ROOF PLAN

This drawing is copyright of Anderson Architecture and may not be copied or reproduced without permission. Dimensions for fixed in items to be checked on site prior to manufacture by ch'd date rev details of revision

AS SUBMITED TO G.C.C. **PLANNING DEPARTMENT**



ANDERSON ARCHITECTURE

Winarth House, Lower Newmarket Road, Newmarket, Nailsworth, Stroud, Gloucestershire GL6 0RW

www.anderson-architecture.co.uk

client MR WHITE

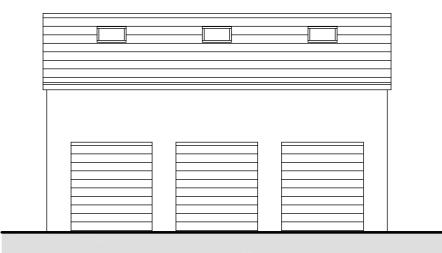
project PROPOSED EXTENSIONS, INTERNAL ALTERATIONS & GARAGE ALTERATIONS TO 66 CHELTENHAM ROAD, GLOUCESTER description

PROPOSED

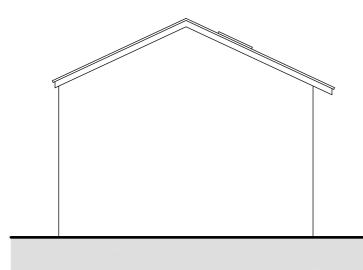
FLOOR PLANG, ROOF PLAN, ELEVATIONG & SECTIONS


cale	1.100	

^{scale} 1:100		date MARCH 2022		
drawn	checked	drawing no	drg.size	
AMA	MJA	1889/02	AI	



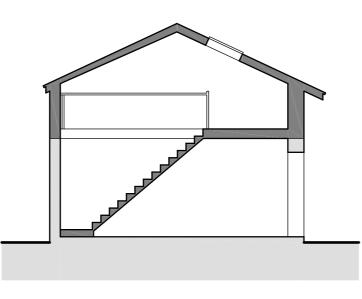




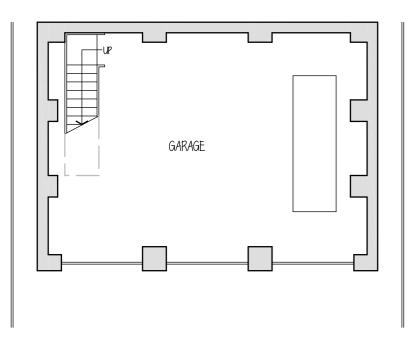


SOUTH WEST ELEVATION

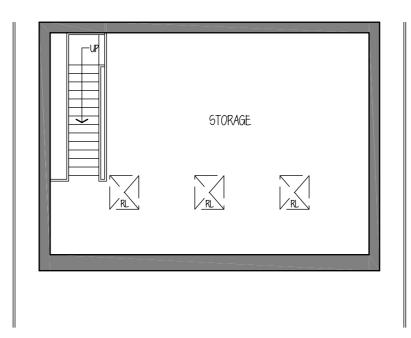
SOUTH EAST ELEVATION



SECTION A-A



GARAGE FLOOR PLAN

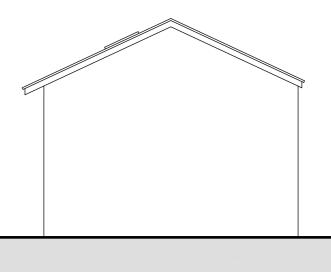


GARAGE FLOOR PLAN

This drawing is copyright of Anderson Architecture and may not be copied or reproduced without permission. Dimensions for fixed in items to be checked on site prior to manufacture

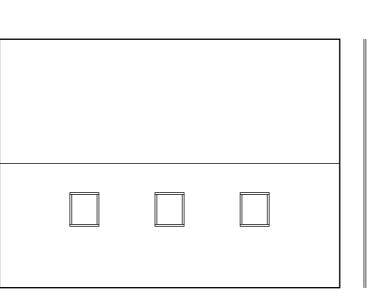
ev details of revision

by ch'd date



NORTH EAST ELEVATION

AS SUBMITED TO G.C.C. **PLANNING DEPARTMENT**



GARAGE ROOF PLAN



ANDERSON ARCHITECTURE

Winarth House, Lower Newmarket Road, Newmarket, Nailsworth, Stroud, Gloucestershire GL6 ORW

www.anderson-architecture.co.uk

client

MR WHITE

project

PROPOSED EXTENSIONS, INTERNAL ALTERATIONS \$ GARAGE ALTERATIONS TO 66 CHELTENHAM ROAD, GLOUCESTER

description

PROPOSED - GARAGE FLOOR PLANG, ROOF PLAN, ELEVATIONS & SECTIONS

^{scale} 1:100		^{date} J	ANUARY 2	2022
drawn	checked	drawing no	C	drg.size
AMA	AMA	1889/04		A2