

Development Control Gloucester City Council PO Box 3252, Gloucester, GL1 9FW 01452 396396 development.control@gloucester.gov.uk www.gloucester.gov.uk/planning

Application for Planning Permission

Town and Country Planning Act 1990 (as amended)

Publication of applications on planning authority websites

Please note that the information provided on this application form and in supporting documents may be published on the Authority's website. If you require any further clarification, please contact the Authority's planning department.

Site Location

Disclaimer: We can only make recommendations based on the answers given in the questions.

If you cannot provide a postcode, the description of site location must be completed. Please provide the most accurate site description you can, to help locate the site - for example "field to the North of the Post Office".

Number	13			
Suffix				
Property Name				
Address Line 1				
Cleeve Road				
Address Line 2				
Address Line 3				
Gloucestershire				
Town/city				
Gloucester				
Postcode				
GL4 6AL				
Description of site location must	be completed if postcode is not known:			
Easting (x)	Northing (y)			
384987	215957			
Description				

Applicant Details

Name/Company

Title

Mr.

First name

Daniel

Surname

Herd

Company Name

Address

Address line 1

13 Cleeve Road

Address line 2

Matson

Address line 3

Gloucestershire

Town/City

Gloucester

Country

Postcode

GL4 6AL

Are you an agent acting on behalf of the applicant?

⊘ Yes

⊖ No

Contact Details

Primary number

***** REDACTED ******

Secondary number

Fax number

Email address

Agent Details

Name/Company

Title

First name

Russell

Surname

Elliott

Company Name

MDHP

Address

Address line 1

52 High Street

Address line 2

Address line 3

Town/City

STONEHOUSE

Country

l Inited	Kingdom
United	Kinguom

Postcode

GL10 2NA

Contact Details

Primary number

***** REDACTED ******

Secondary number

Fax number

Email address

***** REDACTED ******

Site Area

What is the measurement of the site area? (numeric characters only).

301.34

Unit

Sq. metres

Description of the Proposal

Please note in regard to:

- Fire Statements From 1 August 2021, planning applications for buildings of over 18 metres (or 7 stories) tall containing more than one dwelling will require a 'Fire Statement' for the application to be considered valid. There are some exemptions. <u>View government planning guidance on fire statements or access the fire statement template and guidance</u>.
- Permission In Principle If you are applying for Technical Details Consent on a site that has been granted Permission In Principle, please include the relevant details in the description below.
- **Public Service Infrastructure** From 1 August 2021, applications for certain public service infrastructure developments will be eligible for faster determination timeframes. See help for further details or <u>view government planning guidance on determination periods</u>.

Description

Please describe details of the proposed development or works including any change of use

Proposed new dwelling to replace existing garage.

Has the work or change of use already started?

○ Yes⊘ No

Existing Use

Please describe the current use of the site

Dwelling and associated garage/amenity space.

Is the site currently vacant?

() Yes

⊘No

Does the proposal involve any of the following? If Yes, you will need to submit an appropriate contamination assessment with your application.

Land which is known to be contaminated
⊖ Yes
⊗ No
Land where contamination is suspected for all or part of the site
⊖ Yes
⊗ No
A proposed use that would be particularly vulnerable to the presence of contamination
⊘ Yes
○ No

Materials

Does the proposed development require any materials to be used externally?

⊘ Yes

⊖ No

Please provide a description of existing and proposed materials and finishes to be used externally (including type, colour and name for each material)

Type: Walls

Existing materials and finishes:

Render

Proposed materials and finishes:

Render to match existing

Type:

Roof

Existing materials and finishes:

Clay tiles to main roof, corrugated roof to garage and flat roof to porch.

Proposed materials and finishes:

Clay tiles to match existing dwelling.

Type: Windows

Existing materials and finishes:

UPVC

Proposed materials and finishes:

UPVC to match existing

Type: Doors

Existing materials and finishes: UPVC

Proposed materials and finishes: UPVC to match existing

Are you supplying additional information on submitted plans, drawings or a design and access statement?

⊘ Yes

ONo

If Yes, please state references for the plans, drawings and/or design and access statement

21214/1A PROPOSED NEW DWELLING Existing Site Plan 21214/2A PROPOSED NEW DWELLING Existing Survey : Plans & Elevations 21214/3A PROPOSED NEW DWELLING Proposed Site & Floor Plans 21214/4A PROPOSED NEW DWELLING Proposed Block Plan & Elevations CIL Form 1 : Additional Information

Pedestrian and Vehicle Access, Roads and Rights of Way

Is a new or altered vehicular access proposed to or from the public highway? ⊘ Yes () No Is a new or altered pedestrian access proposed to or from the public highway? ⊖ Yes ⊘No Are there any new public roads to be provided within the site? () Yes ⊘ No Are there any new public rights of way to be provided within or adjacent to the site? ◯ Yes ⊘ No Do the proposals require any diversions/extinguishments and/or creation of rights of way? ∩ Yes ⊘ No If you answered Yes to any of the above questions, please show details on your plans/drawings and state their reference numbers 21214/3A PROPOSED NEW DWELLING Proposed Site & Floor Plans

Vehicle Parking

Does the site have any existing vehicle/cycle parking spaces or will the proposed development add/remove any parking spaces?

\odot	Yes
Ο	No

Please provide information on the existing and proposed number of on-site parking spaces

Vehicle Type: Cars
Existing number of spaces: 2
Total proposed (including spaces retained): 4
Difference in spaces: 2

Trees and Hedges

Are there trees or hedges on the proposed development site?

○ Yes⊘ No

And/or: Are there trees or hedges on land adjacent to the proposed development site that could influence the development or might be important as part of the local landscape character?

⊖ Yes ⊘ No

If Yes to either or both of the above, you may need to provide a full tree survey, at the discretion of the local planning authority. If a tree survey is required, this and the accompanying plan should be submitted alongside the application. The local planning authority should make clear on its website what the survey should contain, in accordance with the current 'BS5837: Trees in relation to design, demolition and construction - Recommendations'.

Assessment of Flood Risk

Is the site within an area at risk of flooding? (Check the location on the Government's <u>Flood map for planning</u>. You should also refer to national <u>standing advice</u> and your local planning authority requirements for information as necessary.)

⊖ Yes

⊘ No

Is your proposal within 20 metres of a watercourse (e.g. river, stream or beck)?

0	Yes
\odot	No

Will the proposal increase the flood risk elsewhere?

⊖ Yes

⊘No

How will surface water be disposed of?

Sustainable drainage system

Existing water course

Soakaway

Main sewer

Pond/lake

Biodiversity and Geological Conservation

Is there a reasonable likelihood of the following being affected adversely or conserved and enhanced within the application site, or on land adjacent to or near the application site?

To assist in answering this question correctly, please refer to the help text which provides guidance on determining if any important biodiversity or geological conservation features may be present or nearby; and whether they are likely to be affected by the proposals.

a) Protected and priority species

○ Yes, on the development site

O Yes, on land adjacent to or near the proposed development

⊘ No

b) Designated sites, important habitats or other biodiversity features

O Yes, on the development site

 \bigcirc Yes, on land adjacent to or near the proposed development \oslash No

c) Features of geological conservation importance

- Yes, on the development site
- \bigcirc Yes, on land adjacent to or near the proposed development
- ⊘ No

Supporting information requirements

Where a development proposal is likely to affect features of biodiversity or geological conservation interest, you will need to submit, with the application, sufficient information and assessments to allow the local planning authority to determine the proposal.

Failure to submit all information required will result in your application being deemed invalid. It will not be considered valid until all information required by the local planning authority has been submitted.

Your local planning authority will be able to advise on the content of any assessments that may be required.

Foul Sewage

Please state how foul sewage is to be disposed of:

Mains sewer

Septic tank

Package treatment plant

Cess pit

Other

Unknown

Are you proposing to connect to the existing drainage system?

⊖ Yes

⊖ No

🕑 Unknown

Waste Storage and Collection

Do the plans incorporate areas to store and aid the collection of waste?

⊖ Yes

⊘No

Have arrangements been made for the separate storage and collection of recyclable waste?

⊖ Yes

⊘No

Trade Effluent

Does the proposal involve the need to dispose of trade effluents or trade waste?

⊖ Yes

⊘No

Residential/Dwelling Units

Does your proposal include the gain, loss or change of use of residential units?

⊘ Yes ⊖ No

Please note: This question is based on the current housing categories and types specified by government.

If your application was started before 23 May 2020, the categories and types shown in this question will now have changed. We recommend that you review any information provided to ensure it is correct before the application is submitted.

Proposed

Please select the housing categories that are relevant to the proposed units

Market Housing

Social, Affordable or Intermediate Rent

- Affordable Home Ownership
- Starter Homes
- Self-build and Custom Build

Market Housing

Please specify each type of housing and number of units proposed

Housing Type: Houses						
1 Bedroom: 0						
2 Bedroom: 0						
3 Bedroom: 2						
4+ Bedroom: 0						
Unknown Bedroom: 0						
Total: 2						
Proposed Market Housing	1 Bedroom Total	2 Bedroom Total	3 Bedroom Total	4 Bedroom Total	Unknown	Bedroom Total
Category Totals	0	0	2		Bedroom Total	

Existing

Please select the housing categories for any existing units on the site

- Market Housing
- Social, Affordable or Intermediate Rent
- Affordable Home Ownership
- Starter Homes
- Self-build and Custom Build

Market Housing

Please specify each existing type of housing and number of units on the site

Housing Type: Houses						
1 Bedroom: 0						
2 Bedroom: 0						
3 Bedroom: 1						
4+ Bedroom: 0						
Unknown Bedroom: 0						
Total: 1						
Existing Market Housing	1 Bedroom Total	2 Bedroom Total	3 Bedroom Total	4 Bedroom Total	Unknown	Bedroom Total
Category Totals	0	0	1	0	Bedroom Total	1
Totals						
Total proposed residential units		2				
Total existing residential units		1				
Total net gain or loss of residential units		1				

All Types of Development: Non-Residential Floorspace

Does your proposal involve the loss, gain or change of use of non-residential floorspace? Note that 'non-residential' in this context covers all uses except Use Class C3 Dwellinghouses.

⊖ Yes ⊘ No

Employment

Are there any existing employees on the site or will the proposed development increase or decrease the number of employees?

⊖ Yes

⊘ No

Hours of Opening

Are Hours of Opening relevant to this proposal?

⊖ Yes ⊘ No

Industrial or Commercial Processes and Machinery

Does this proposal involve the carrying out of industrial or commercial activities and processes?

⊖ Yes

⊘No

Is the proposal for a waste management development?

⊖ Yes ⊘ No

Hazardous Substances

Does the proposal involve the use or storage of Hazardous Substances?

⊖ Yes

⊘ No

Site Visit

Can the site be seen from a public road, public footpath, bridleway or other public land?

⊘ Yes

ONo

If the planning authority needs to make an appointment to carry out a site visit, whom should they contact?

○ The agent

⊘ The applicant

O Other person

Pre-application Advice

Has assistance or prior advice been sought from the local authority about this application?

⊘ Yes

ONo

If Yes, please complete the following information about the advice you were given (this will help the authority to deal with this application more efficiently):

Officer name:

Title

First Name

***** REDACTED ******

Surname

***** REDACTED ******

Reference

21/00964/PREAPP

Date (must be pre-application submission)

18/01/2022

Details of the pre-application advice received

In principle the proposal is likely to be supported.

Authority Employee/Member

With respect to the Authority, is the applicant and/or agent one of the following:

- (a) a member of staff
- (b) an elected member
- (c) related to a member of staff
- (d) related to an elected member

It is an important principle of decision-making that the process is open and transparent.

For the purposes of this question, "related to" means related, by birth or otherwise, closely enough that a fair-minded and informed observer, having considered the facts, would conclude that there was bias on the part of the decision-maker in the Local Planning Authority.

Do any of the above statements apply?

⊖ Yes

⊘ No

Ownership Certificates and Agricultural Land Declaration

Certificates under Article 14 - Town and Country Planning (Development Management Procedure) (England) Order 2015 (as amended)

Please answer the following questions to determine which Certificate of Ownership you need to complete: A, B, C or D.

Is the applicant the sole owner of all the land to which this application relates; and has the applicant been the sole owner for more than 21 days?

⊘ Yes ○ No

Is any of the land to which the application relates part of an Agricultural Holding?

⊖ Yes ⊘ No

Certificate Of Ownership - Certificate A

I certify/The applicant certifies that on the day 21 days before the date of this application nobody except myself/ the applicant was the owner* of any part of the land or building to which the application relates, and that none of the land to which the application relates is, or is part of, an agricultural holding**

* "owner" is a person with a freehold interest or leasehold interest with at least 7 years left to run.

** "agricultural holding" has the meaning given by reference to the definition of "agricultural tenant" in section 65(8) of the Act.

NOTE: You should sign Certificate B, C or D, as appropriate, if you are the sole owner of the land or building to which the application relates but the land is, or is part of, an agricultural holding.

Person Role

○ The Applicant⊘ The Agent

Title

First Name
Russell
Surname
Elliott
Declaration Date
31/03/2022
✓ Declaration made

Declaration

I / We hereby apply for Full planning permission as described in this form and accompanying plans/drawings and additional information. I / We confirm that, to the best of my/our knowledge, any facts stated are true and accurate and any opinions given are the genuine options of the persons giving them. I / We also accept that: Once submitted, this information will be transmitted to the Local Planning Authority and, once validated by them, be made available as part of a public register and on the authority's website; our system will automatically generate and send you emails in regard to the submission of this application.

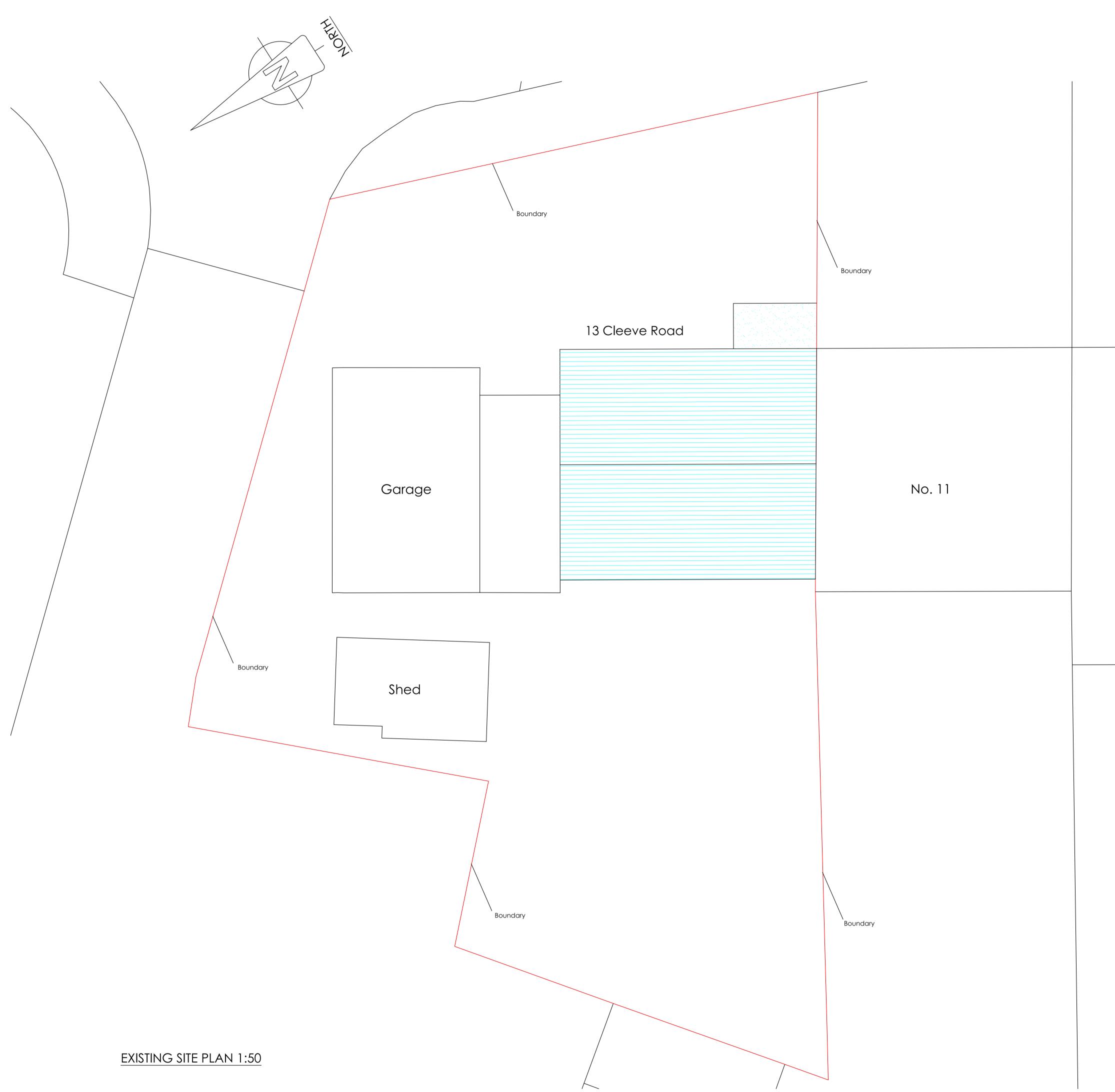
✓ I / We agree to the outlined declaration

Signed

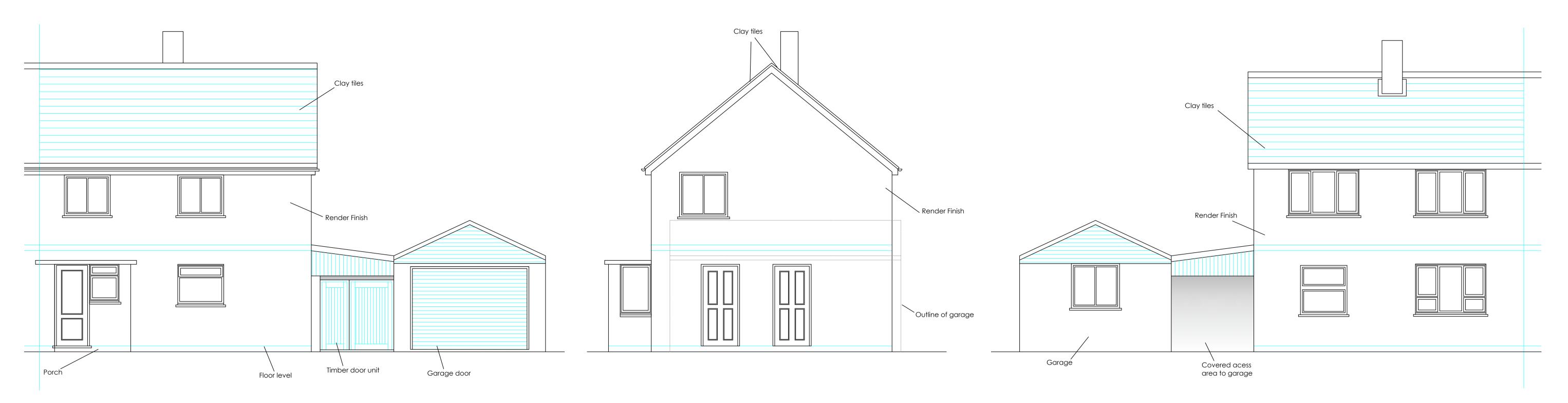
Russell Elliott

Date

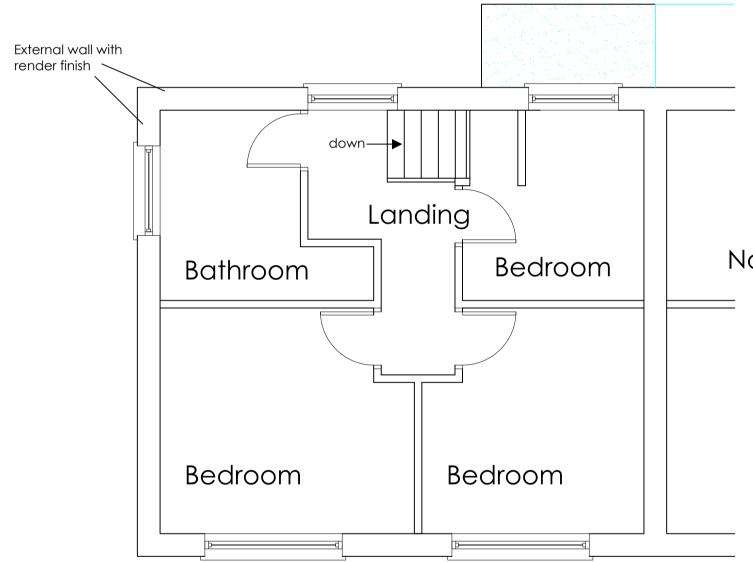
01/04/2022



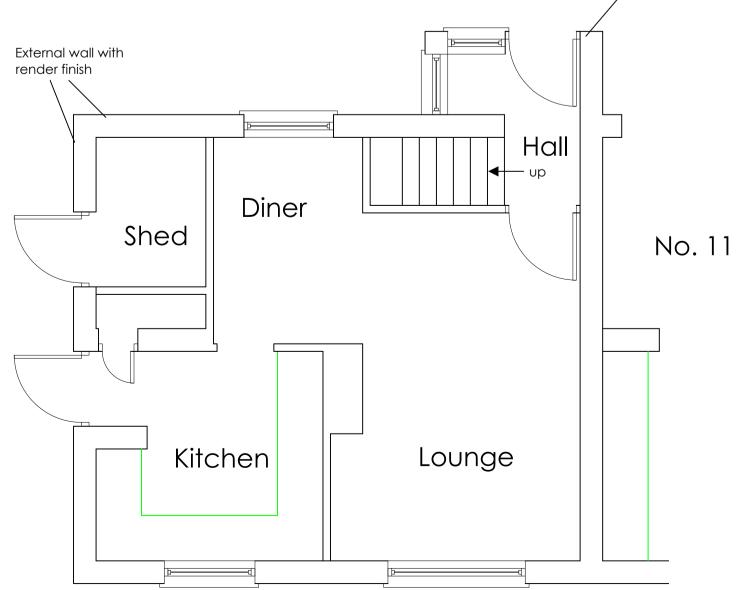
1. Refer to:		
ORIGINAL DRAWING	SIZE	A1
	•	
1.2m @ 1:20 3.0m @ 6.0m @ 1:100 12.0m @		
30.0m @ 1:500 75.0m @ 1	:1250	
SCALE BAR		
]
A Updated extension design	re	Mar 22
Issue Details	Ву	Date
CLIENT		
Mr D Herd		
Mr D Herd		
Mr D Herd • JOB LOCATION	atcop	
Mr D Herd • JOB LOCATION 13 Cleeve Road, Ma		,
Mr D Herd • JOB LOCATION		,
Mr D Herd • JOB LOCATION 13 Cleeve Road, Ma Gloucester, GL4 6A • TITLE	L	
Mr D Herd • JOB LOCATION 13 Cleeve Road, Ma Gloucester, GL4 6A	L	
Mr D Herd • JOB LOCATION 13 Cleeve Road, Ma Gloucester, GL4 6A • TITLE <u>PROPOSED NEW DW</u>	L	
Mr D Herd • JOB LOCATION 13 Cleeve Road, Ma Gloucester, GL4 6A • TITLE	L	
Mr D Herd • JOB LOCATION 13 Cleeve Road, Ma Gloucester, GL4 6A • TITLE <u>PROPOSED NEW DW</u>	L	
Mr D Herd • JOB LOCATION 13 Cleeve Road, Ma Gloucester, GL4 6A • TITLE <u>PROPOSED NEW DW</u> Existing Site Plan All dimensions to be checked o	L /ELLIN	
Mr D Herd • JOB LOCATION 13 Cleeve Road, Ma Gloucester, GL4 6A • TITLE <u>PROPOSED NEW DW</u> Existing Site Plan	L /ELLIN	
Mr D Herd • JOB LOCATION 13 Cleeve Road, Ma Gloucester, GL4 6A • TITLE <u>PROPOSED NEW DW</u> Existing Site Plan All dimensions to be checked of This drawing is COPYRIGHT	L /ELLIN	
Mr D Herd • JOB LOCATION 13 Cleeve Road, Ma Gloucester, GL4 6A • TITLE <u>PROPOSED NEW DW</u> Existing Site Plan All dimensions to be checked o	L /ELLIN	
Mr D Herd • JOB LOCATION 13 Cleeve Road, Ma Gloucester, GL4 6A • TITLE <u>PROPOSED NEW DW</u> Existing Site Plan All dimensions to be checked of This drawing is COPYRIGHT	L /ELLIN n site	۱ <u>G</u>
Mr D Herd • JOB LOCATION 13 Cleeve Road, Ma Gloucester, GL4 6A • TITLE <u>PROPOSED NEW DW</u> Existing Site Plan All dimensions to be checked of This drawing is COPYRIGHT	L /ELLIN n site	۱ <u>G</u>
Mr D Herd • JOB LOCATION 13 Cleeve Road, Ma Gloucester, GL4 6A • TITLE <u>PROPOSED NEW DW</u> Existing Site Plan All dimensions to be checked of This drawing is COPYRIGHT	L /ELLIN n site	۱ <u>G</u>
Mr D Herd • JOB LOCATION 13 Cleeve Road, Ma Gloucester, GL4 6A • TITLE <u>PROPOSED NEW DW</u> Existing Site Plan All dimensions to be checked of This drawing is COPYRIGHT	L /ELLIN n site	۱ <u>G</u>
Mr D Herd • JOB LOCATION 13 Cleeve Road, Mc Gloucester, GL4 6AI • TITLE <u>PROPOSED NEW DW</u> Existing Site Plan All dimensions to be checked of This drawing is COPYRIGHT MDDHP <u>Consulting Civil & Structural</u>	L /ELLIN n site	۱ <u>G</u>
Mr D Herd • JOB LOCATION 13 Cleeve Road, Mc Gloucester, GL4 6A • TITLE <u>PROPOSED NEW DW</u> Existing Site Plan All dimensions to be checked of This drawing is COPYRIGHT MDDHP Consulting Civil & Structural • DRAWN cle	L /ELLIN n site Enginee	۱ <u>G</u>
Mr D Herd • JOB LOCATION 13 Cleeve Road, Ma Gloucester, GL4 6AI • TITLE <u>PROPOSED NEW DW</u> Existing Site Plan All dimensions to be checked or This drawing is COPYRIGHT All dimensions to be checked or Consulting Civil & Structural	L /ELLIN n site Enginee	۱ <u>G</u>
Mr D Herd • JOB LOCATION 13 Cleeve Road, Ma Gloucester, GL4 6A • TITLE <u>PROPOSED NEW DW</u> Existing Site Plan All dimensions to be checked of This drawing is COPYRIGHT All dimensi	L /ELLIN n site Enginee	۱ <u>G</u>
Mr D Herd • JOB LOCATION 13 Cleeve Road, Ma Gloucester, GL4 6AI • TITLE <u>PROPOSED NEW DW</u> Existing Site Plan All dimensions to be checked or This drawing is COPYRIGHT All dimensions to be checked or Consulting Civil & Structural	L /ELLIN n site Enginee	۱ <u>G</u>



EXISTING FRONT ELEVATION 1:50



EXISTING FIRST FLOOR PLAN 1:50



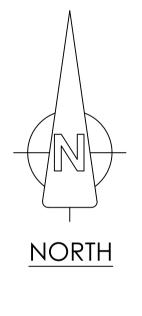
EXISTING GROUND FLOOR PLAN 1:50

EXISTING SIDE ELEVATION 1:50

No. 11

Entrance porch

NORTH





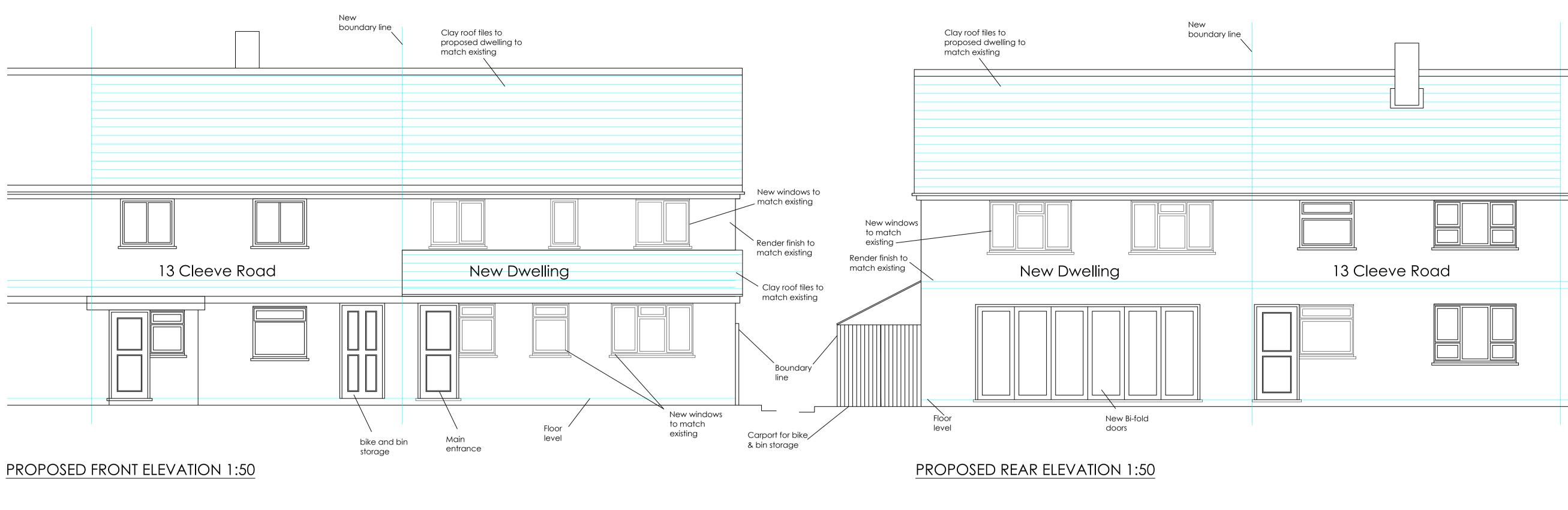
EXISTING LOCATION PLAN 1:1250

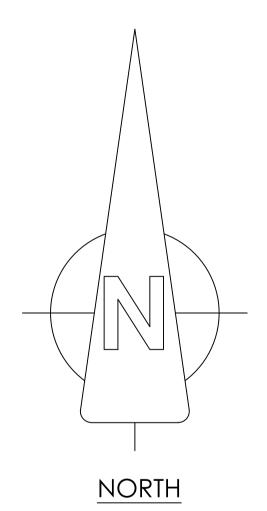


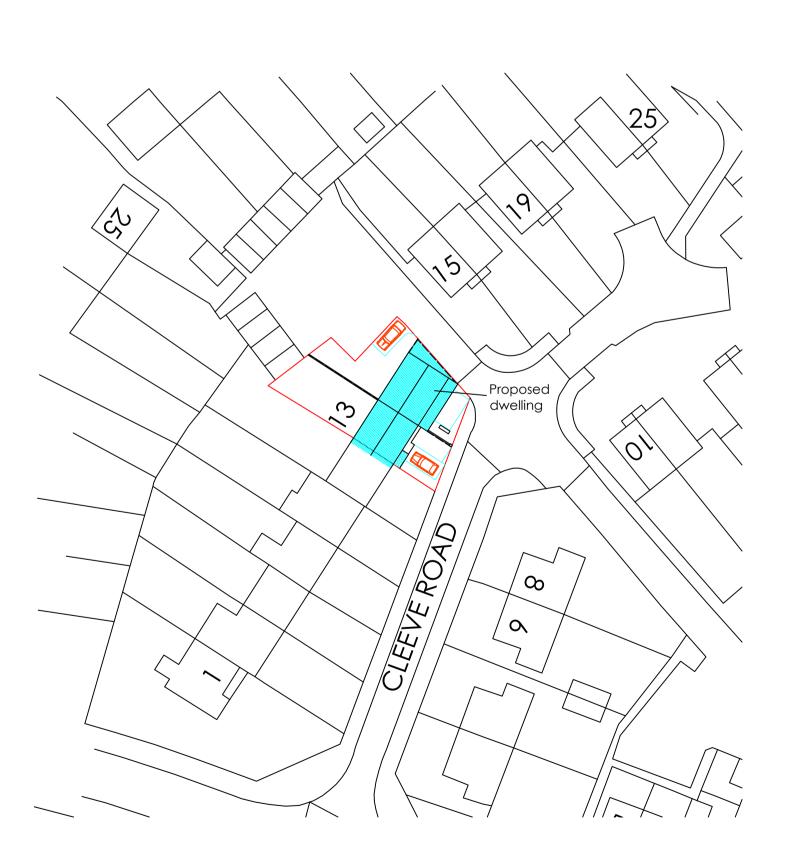
EXISTING BLOCK PLAN 1:500

EXISTING REAR ELEVATION 1:50

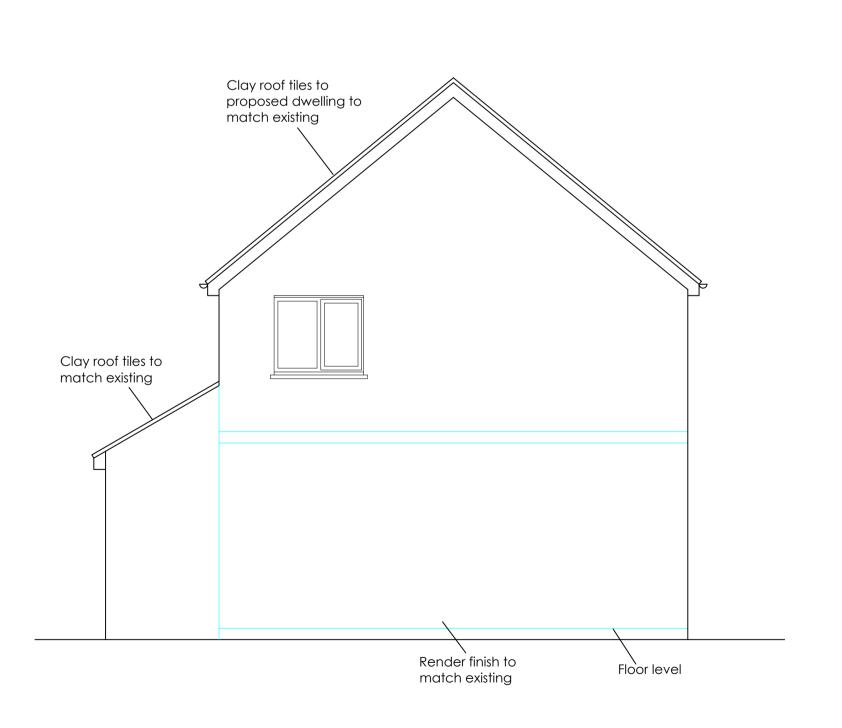
• NOTES				
1. Refer to:				
ORIGINAL DRAWING SIZE A1				
1.2m @ 1:20 3.0m @ 1:50 6.0m @ 1:100 12.0m @ 1:200 30.0m @ 1:500 75.0m @ 1:1250				
AUpdated extension designreMar 22IssueDetailsByDate				
• CLIENT Mr D Herd				
 JOB LOCATION 13 Cleeve Road, Matson, Gloucester, GL4 6AL 				
• TITLE <u>PROPOSED NEW DWELLING</u> Existing survey Plans & Elevations				
All dimensions to be checked on site This drawing is COPYRIGHT				
Consulting Civil & Structural Engineers				
• DRAWN cle • SCALE • DATE July 21 1:1250 1:500 • DRAWING No. DRAWING No. 1:100 1:50				
21214/2A				







PROPOSED BLOCK PLAN 1:500



PROPOSED SIDE ELEVATION 1:50

1. Re	efer to:	
0	RIGINAL DRAWING	G SIZE A 1
	1.2m @ 1:20 3.0m 6.0m @ 1:100 12.0m @ 30.0m @ 1:500 75.0m @ ► SCALE BAR	
В	Updated to planners comments	cs Apr 22
A Issue	Updated extension design Details	reMar 22ByDate
_	Mr D Herd	
1	ob location 3 Cleeve Road, M Gloucester, GL4 6A	•
<u>Р</u> Р	TLE PROPOSED NEW DV Proposed Site Plans Elevations	
1	II dimensions to be checked his drawing is COPYRIGHT	on site
	S2 High Street Stonehouse Gloss Telephone: 01453 8245 email: consult@mdhp.cc	GL10 2NA 551 co.uk
	PRAWN CS • SCA PATE Mar 21 1:50	
• D	RAWING No.	

NOTES