

This form is specifically designed to be printed and completed offline.

Please complete this form in block capitals using black ink to facilitate scanning.

You are advised to read the accompanying guidance notes and per-question help text.

If you would rather make this application online, you can do so on our website: https://www.planningportal.co.uk/apply

# Application for Planning Permission and Listed Building Consent for alterations, extension or demolition of a listed building

Town and Country Planning Act 1990 (as amended)

Planning (Listed Buildings and Conservation Areas) Act 1990 (as amended)

#### **Privacy Notice**

This form is provided by Planning Portal and based on the requirements provided by Government for the sole purpose of submitting information to the Local Planning Authority in accordance with the legislation detailed on this form and The Town and Country Planni (Development Management Procedure) (England) Order 2015 (as amended).

Please be aware that once you have downloaded this form, Planning Portal will have no access to the form or the data you enter into it. Any subsequent use of this form is solely at your discretion, including the choice to complete and submit it to the Local Planning Authoring agreement with the declaration section.

Upon receipt of this form and any supporting information, it is the responsibility of the Local Planning Authority to inform you of its obligations in regards to the processing of your application. Please refer to its website for further information on any legal, regulatory a commercial requirements relating to information security and data protection of the information you have provided.

#### Local Planning Authority details:



Development Contro Gloucester City Counci PO Box 3252, Gloucester, GL1 9FV 01452 396390 development.control@gloucester.gov.uk www.gloucester.gov.uk/planning

#### **Publication on Local Planning Authority websites**

Information provided on this form and in supporting documents may be published on the authority's planning register and website. Please ensure that the information you submit is accurate and correct and does not include personal or sensitive information. If you require any further clarification, please contact the Local Planning Authority directly.

1. Applicant Name and Address	2. Agent Name and Address
Title: Miss First name: ZAINB,	Title: Me First name: DAV ID
Last name: HANSCOT	Last name: WILLIAM
Company (optional):	Company (optional):
Unit: House number: 28 House suffix:	Unit: House House suffix:
House name:	House SPRINGBANK
Address 1: VICARAGE ROAD	Address 1: HIGH STREET
Address 2:	Address 2:
Address 3:	Address 3:
TOWN: GLOCESTER	Town: DRY BROOK
County: CLOS	County: CLOS
Country: ENGLAND	Country: ENGLAND
Postcode: GLIALD	Postcode: GLI7 9ER

3. Description of Proposed Works	en e
Please describe the proposed works:	
2 STOREY EXTENSION TO A SINGLE STOREY EXTENS	SIDE OF PROPORTY WITH SION TO ROAR
Has the work already started?  Yes No	
If Yes, please state when the work was started (DD/MM/YYYY):	(date must be pre-application subm
Has the work already been completed?  Yes No  If Yes, please state when the work was completed (DD/MM/YYYY):	(date must be pre-application subm
4. Site Address Details  Please provide the full postal address of the application site.  Unit: House number: 28 House suffix:  House name:  Address 1: Y1CARPGE READ  Address 3: Town: GLECTER  County: GLES  Postcode (optional): GLI-ALD	S. Pedestrian and Vehicle Access, Roads and Rights of Is a new or altered vehicle access proposed to or from the public highway?   Yes   Is a new or altered pedestrian access proposed to or from the public highway?   Yes   Yes
Has assistance or prior advice been sought from the local authority about this application?  If Yes, please complete the following information about the advice you were given. (This will help the authority to deal with this application more efficiently).  Please tick if the full contact details are not known, and then complete as much possible:  Officer name:  Date (DD MM YYYY):  (must be pre-application submission)	7. Trees and Hedges  Are there any trees or hedges on your own property or on adjoining properties which are within falling distance of your proposed, development?  If Yes, please mark their position on a scaled plan and state the reference number of any plans or drawin  Will any trees or hedges need to be removed or pruned in order to carry out your proposal?  If Yes, please show on your plans which trees by giving their
Details of the pre-application advice received:	numbers e.g. T1, T2 etc, state the reference number of the parawing(s) and indicate the scale.

If Yes, please describe				· · · · · · · · · · · · · · · · · · ·
			·	
neans related, by Dirti	loyee / Member  iple of decision-making that the process is open or otherwise, closely enough that a fair miners bias on the part of the decision-maker in the	ded and informed obs	server having considered th	stion, "related e facts, would
		Yes No	With respect to the author (a) a member of staff (b) an elected member (c) related to a member of	staff
If Voe plagge provide	dataila of the in a second of the		(d) related to an elected m	ember
ii. i es, piease provide (	details of their name, role and how you are re	lated to them.	······································	<del>.</del>
		*	•	
	Si 6.	-	_	
:				
0. Materials				-
	te what materials are to be used externally. I	nclude type, colour ai	nd name for each material-	
				1
	Existing (where applicable)	Proposed	<u>.</u> .	Not applicable
	FAGNA BRICK	To MA		
Walls	25. 11.56	EXIST	(IDQ)	, <sub>v</sub> ,
•				
<u> </u>	SLATE		<u> </u>	,
Roof	J-1( - 2	) t .	-M	
****				
	* 41,			
 Windows	WHITE UPVE	(1	i, -	
	WHITE UPIC	11	1) =	
Doors				
	. •			
		<del></del>		
	_			
Boundary treatments e.g. fences, walls)	· · · · · · · · · · · · · · · · · · ·			

10. Materials If applicable, please s	state what materials are to be used externally. Include type, colour and name for each material:	·	
Vehicle access and hard-standing			-
Lighting		•	
Others (please specify)	<u></u>		_
Are you supplying add	ditional information on submitted plan(s)/drawing(s)/design and access statement?  Yes erences for the plan(s)/drawing(s)/design and access statement:		

## 11. Ownership Certificates and Agricultural Land Declaration (continued) CERTIFICATE OF OWNERSHIP - CERTIFICATE C Town and Country Planning (Development Management Procedure) (England) Order 2015 Certificate under Article 14 I certify/ The applicant certifies that: Neither Certificate A or B can be issued for this application All reasonable steps have been taken to find out the names and addresses of the other owners\* and/or agricultural tenants the land or building, or of a part of it, but I have/ the applicant has been unable to do so. \* "owner" is a person with a freehold interest or leasehold interest with at least 7 years left to run. \*\* "agricultural tenant" has the meaning given in section 65(8) of the Town and Country Planning Act 1990 The steps taken were: Name of Owner / Agricultural Tenant Date Notice Se Notice of the application has been published in the following newspaper On the following date (which must not be ear than 21 days before the date of the application (circulating in the area where the land is situated): Signed - Applicant: Or signed - Agent: Date (DD/MM/ CERTIFICATE OF OWNERSHIP - CERTIFICATE D Town and Country Planning (Development Management Procedure) (England) Order 2015 Certificate under Article 14 Certificate A cannot be issued for this application

I certify/ The applicant certifies that:

All reasonable steps have been taken to find out the names and addresses of everyone else who, on the day 21 days before t date of this application, was the owner\* and/or agricultural tenant\*\* of any part of the land to which this application relates, have/ the applicant has been unable to do so.

\* "owner" is a person with a freehold interest or leasehold interest with at least 7 years left to run.
\*\* "agricultural tenant" has the meaning given in section 65(8) of the Town and Country Planning Act 1990 The steps taken were:

Notice of the application (circulating in the area w	has been published in the follo here the land is situated):	wing newspaper	On the following date (which must not be earl than 21 days before the date of the application
Signed - Applicant:	man a man and and an an an an an an	Or signed - Agent:	Date (DD/MM/Y

#### 11. Ownership Certificates and Agricultural Land Declaration

One Certificate A, B, C, or D, must be completed with this application form CERTIFICATE OF OWNERSHIP - CERTIFICATE A

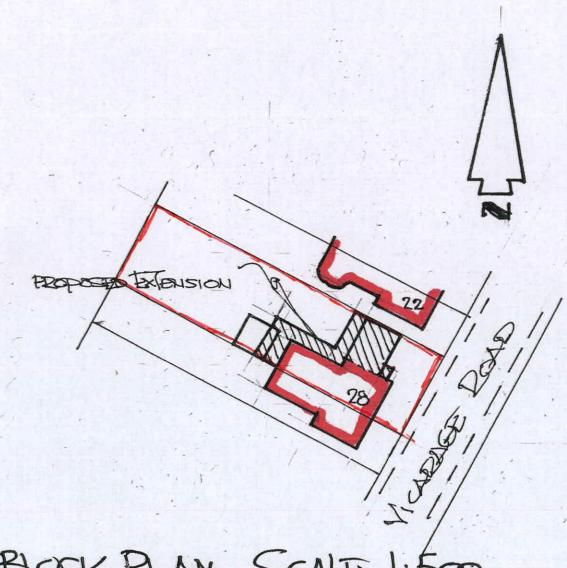
Town and Country Planning (Development Management Procedure) (England) Order 2015 Certificate under Article 14 I certify/The applicant certifies that on the day 21 days before the date of this application nobody except myself/ the applicant was the owner of any part of the land or building to which the application relates, and that none of the land to which the application relates is part of, an agricultural holding\*\*

NOTE: You should sign Certificate B, C or D, as appropriate, if you are the sole owner of the land or building to which the application relates but the land is, or is part of, an agricultural holding.

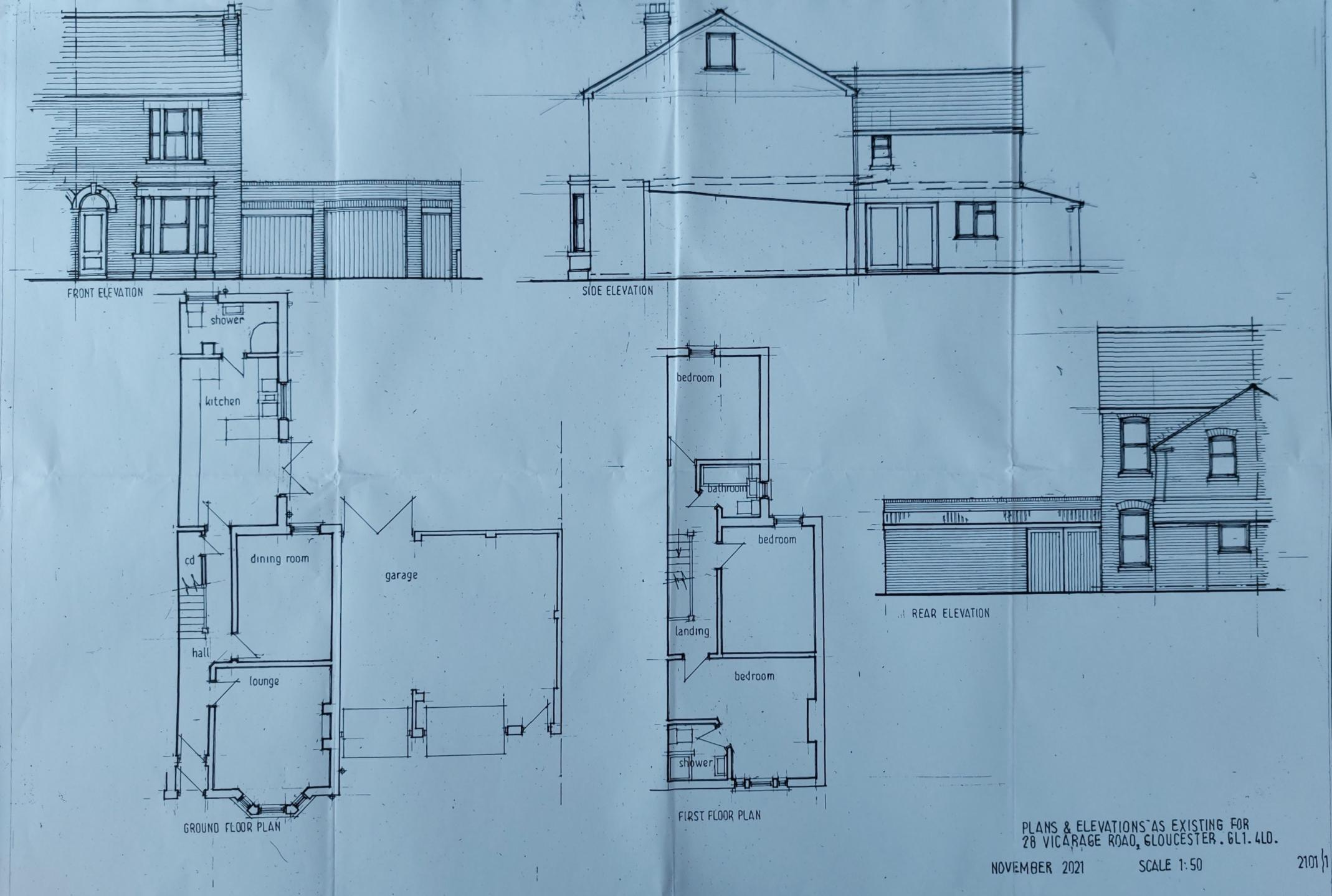
Signed - Applicant:		Date (DD/MM/Y
		13/12/2
"Owner" is a person with a freehold interest	CERTIFICATE OF OWNERSHIP - CERTIFICATE Belopment Management Procedure) (England) Order 2015 Certify the applicant has given the requisite notice to everyone else (as It, was the owner* and/or agricultural tenant** of any part of the it or leasehold interest with at least 7 years left to run. En in section 65(8) of the Town and Country Planning Act 1990	icate under Article 14 isted below) who, on th and or building to whic
Name of Owner / Agricultural Tenant	Address	Date Notice Serv
	The transfer of the same of th	
		·
ligned - Applicant:		
пунсы - Аррисанс	Or signed - Agent:	Date (DD/MM/YY

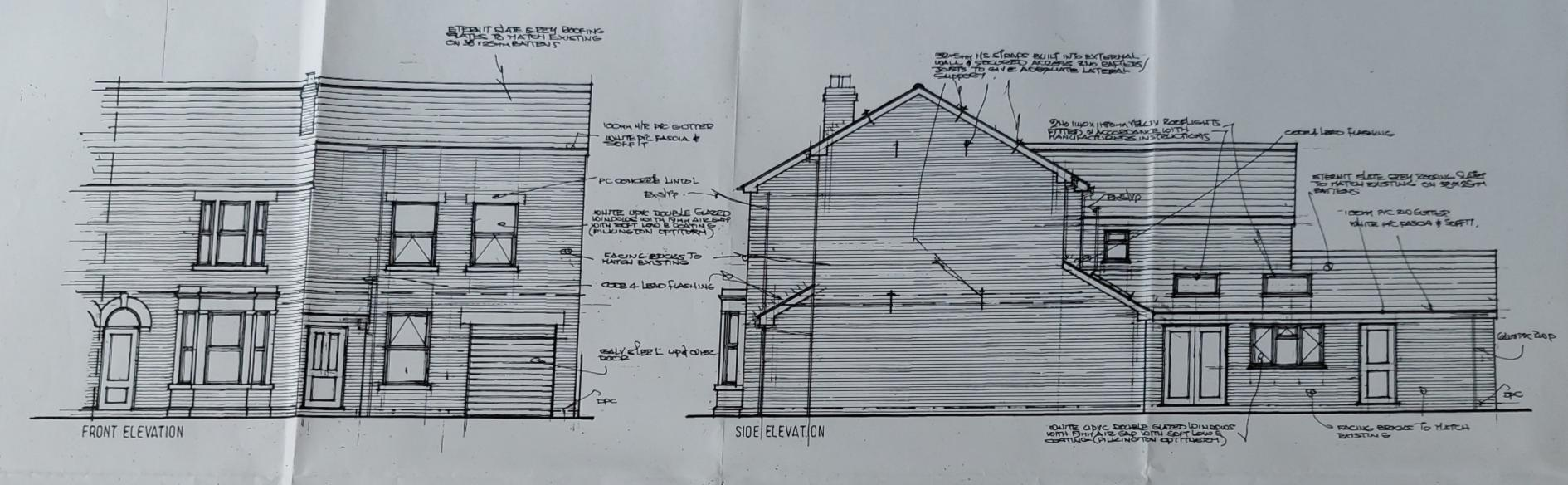
•	•	
	12. Planning Application Requirements - (	
	Please read the following checklist to make sure you to information required will result in your application be the Local Planning Authority (LPA) has been submitted.	have sent all the information in support of your proposal. Failure to submit all sing deemed invalid. It will not be considered valid until all information required ad.
		original and 3 copies* of a The correct fee:
	The original and 3 copies* of a plan which identifies the land to which the application relates drawn to an identified scale and showing the direction of North:	posed works fall within a The original and 3 copies* of the servation area or completed, dated Ownership certificate (A, B, C or D – as applicable) and Article 14 Certificate (Agricultural Holdings):
	The original and 3 copies* of other plans and drawings or information necessary to describe the subject of the application:	
	LPAS III av alsu accept supporting documents in electr	t provide the original plus three copies of the form and supporting documents ( ed electronically or, the LPA indicate that a smaller number of copies is required onic format by post (for example, on a CD, DVD or USB memory stick). ontact their planning department to discuss these options.
	13. Declaration	
	I/we hereby apply for planning permission/consent as information. I/we confirm that, to the best of my/our k genuine opinions of the person(s) giving them.	s described in this form and the accompanying plans/drawings and additional knowledge, any facts stated are true and accurate and any opinions given are th
	Signed - Applicant:	Date (DD/MM/YYYY):
		13/12/2) (date can
1		pre-applic
	14. Applicant Contact Details	15. Agent Contact Details
	Telephone numbers	Telephone numbers
	16. Site Visit	
	Can the site be seen from a public road, public footpat	
	Can the site be seen from a public road, public footpat	ent to carry out only one   Agent   Applicant   Other (if different from
	Can the site be seen from a public road, public footpat	ent to carry — Other (if different force
	Can the site be seen from a public road, public footpat If the planning authority needs to make an appointme out a site visit, whom should they contact? (Please sele	ent to carry Interpretation Applicant Other (if different from
	Can the site be seen from a public road, public footpat If the planning authority needs to make an appointme out a site visit, whom should they contact? (Please sele	ent to carry out only one) Agent Applicant Other (if different from

/



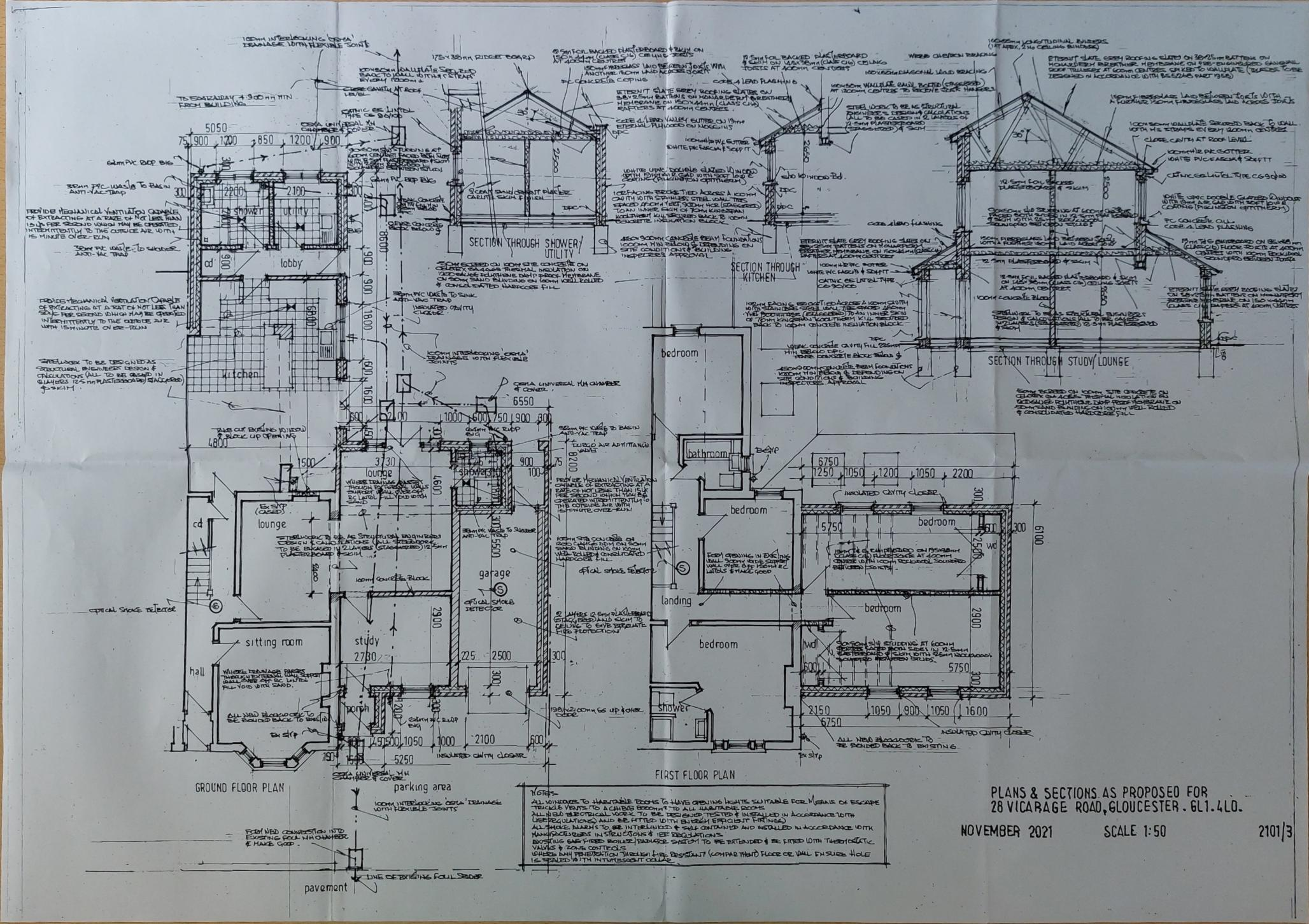
BLOOK PLAN SCALE 1:500







ELEVATIONS AS PROPOSED FOR 28 VICARAGE Rd. GLOUCESTER.GL1.4LD.







### 28 Vicarage Road, Gloucester, GL1 4LD



Map area bounded by: 384047,217293 384189,217435. Produced on 14 December 2021 from the OS National Geographic Database. Reproduction in whole or part is prohibited without the prior permission of Ordnance Survey. © Crown copyright 2021. Supplied by UKPlanningMaps.com a licensed OS partner (100054135). Unique plan reference: p2c/uk/727929/984486